Appendix 5: SHLAA maps

The maps on the following pages detail the findings of the SHLAA for each settlement. The maps are colour coded as follows:



Site meets the tests set in the SHLAA



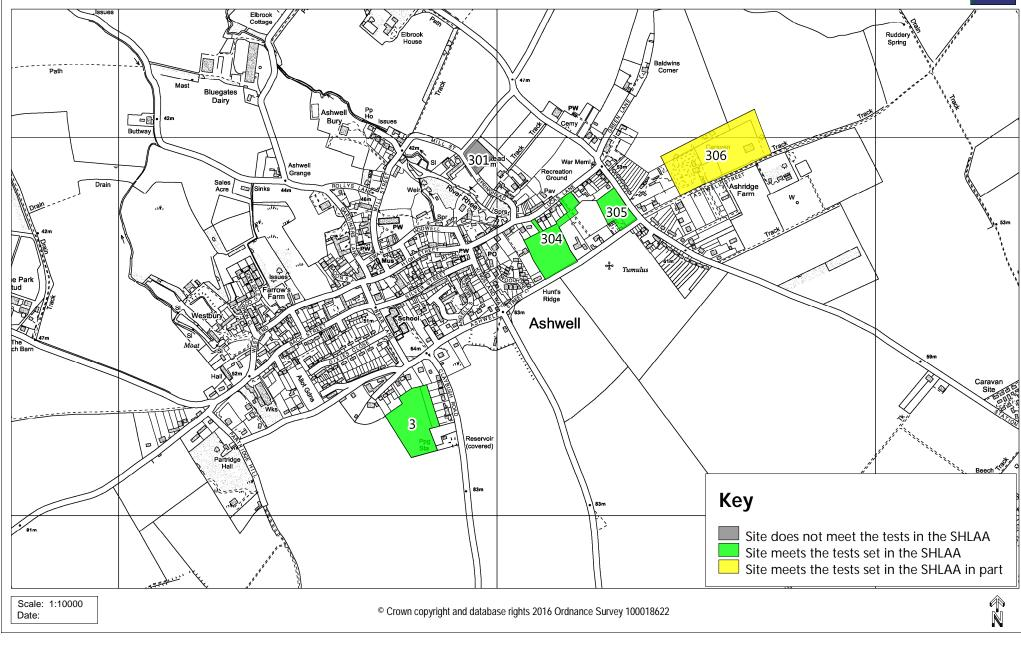
Site meets the tests set in the SHLAA in part



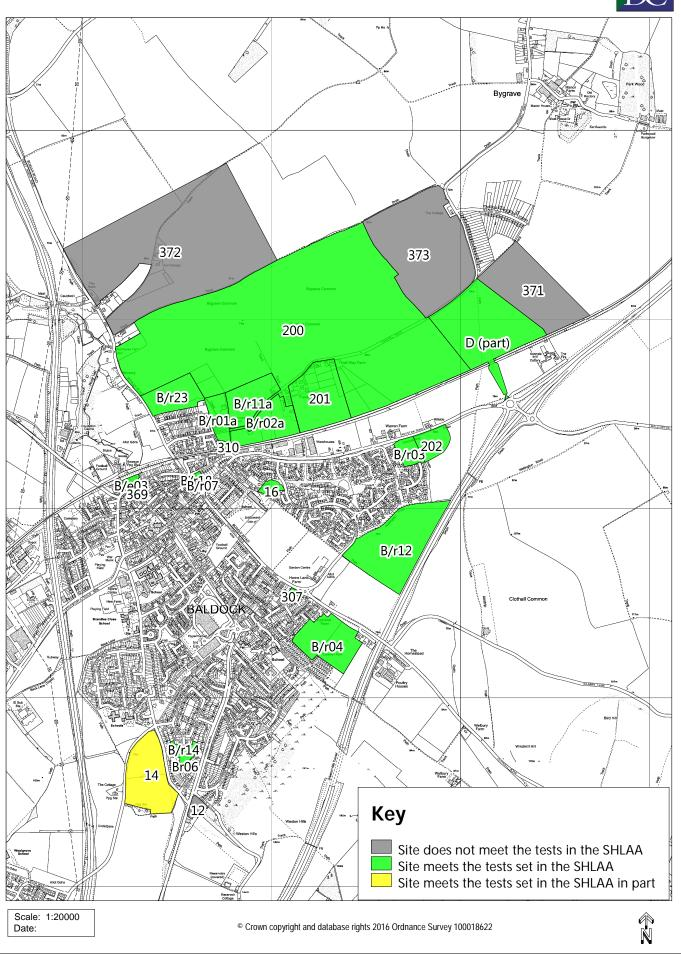
Site does not meet the tests in the SHLAA

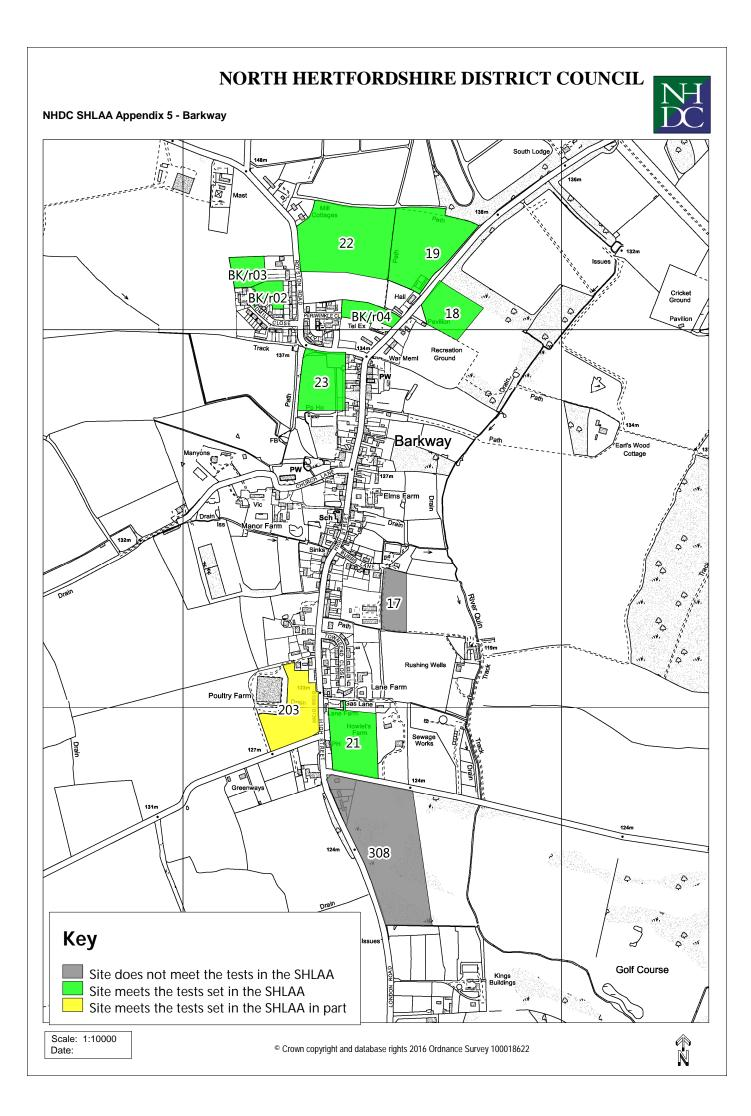


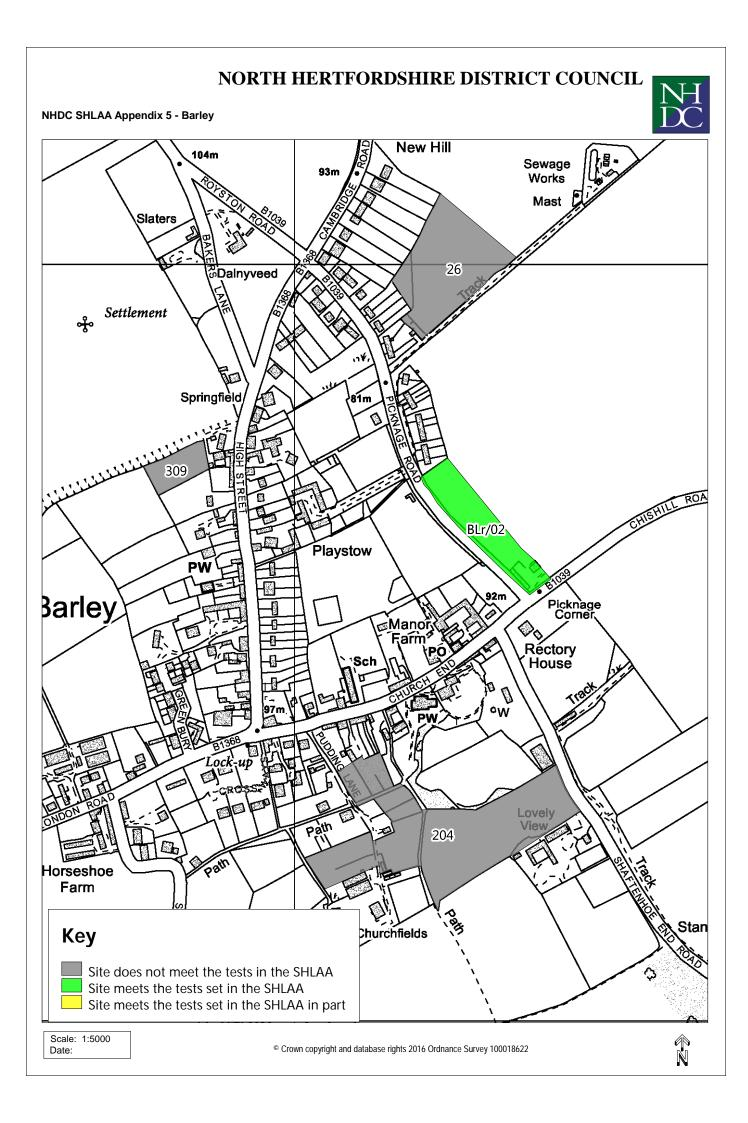
NHDC SHLAA Appendix 5 - Ashwell

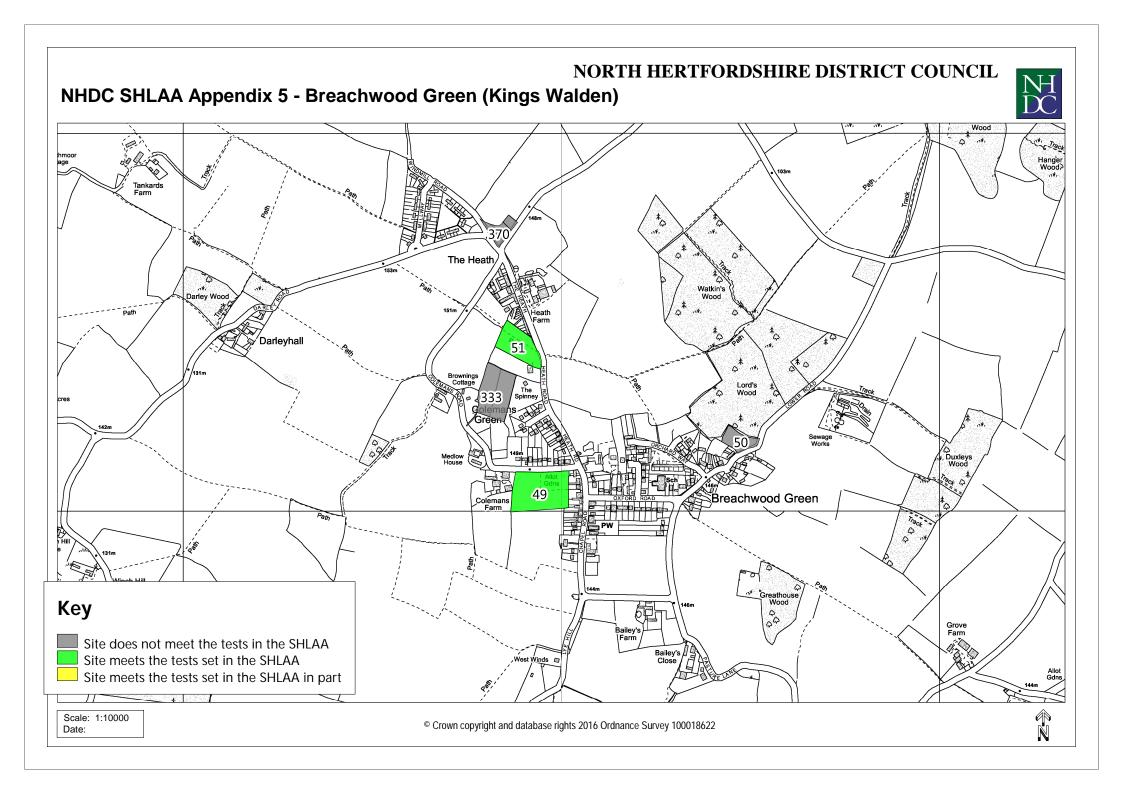


NHDC SHLAA Appendix 5 - Baldock



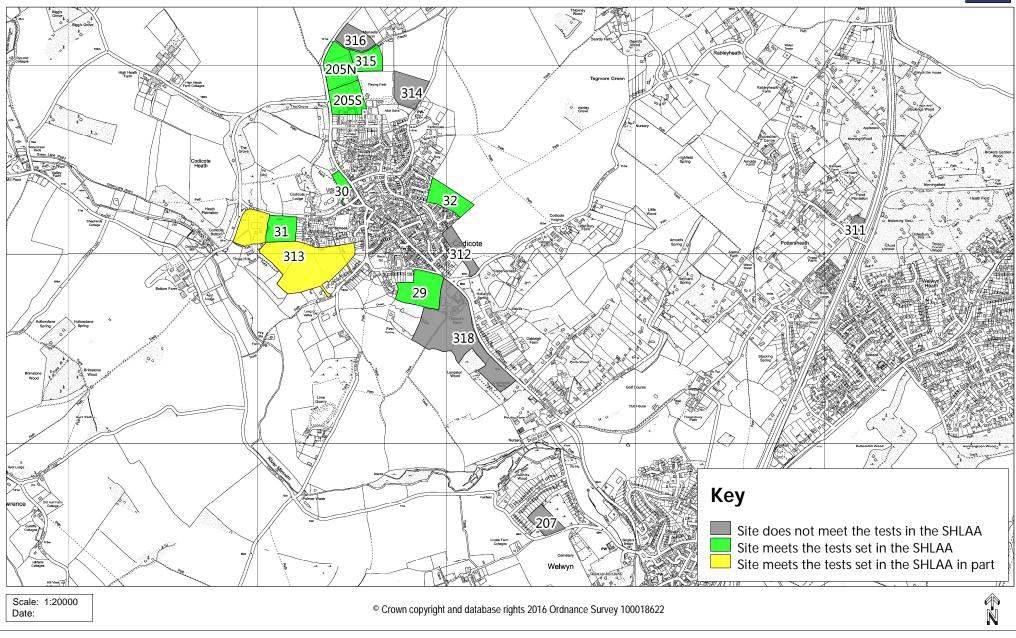






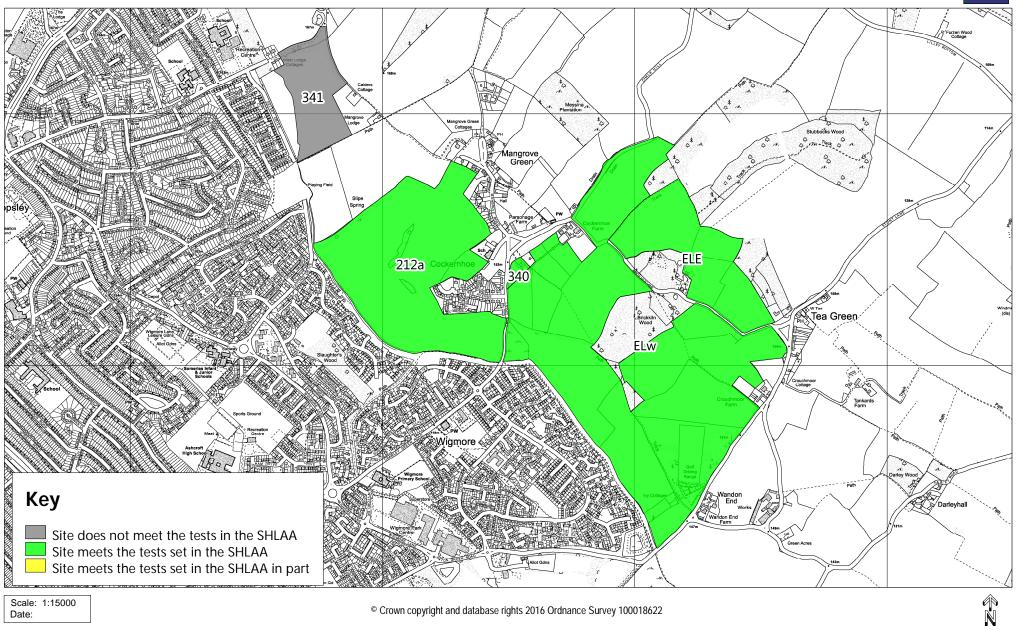


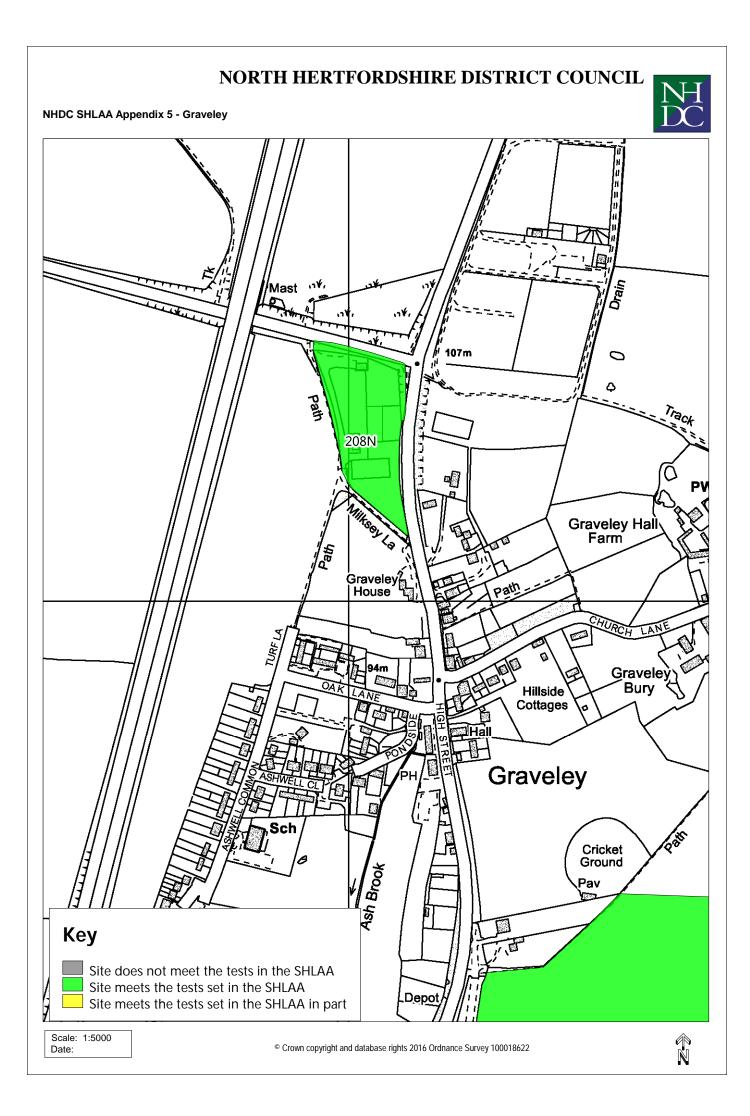
NHDC SHLAA Appendix 5 - Codicote





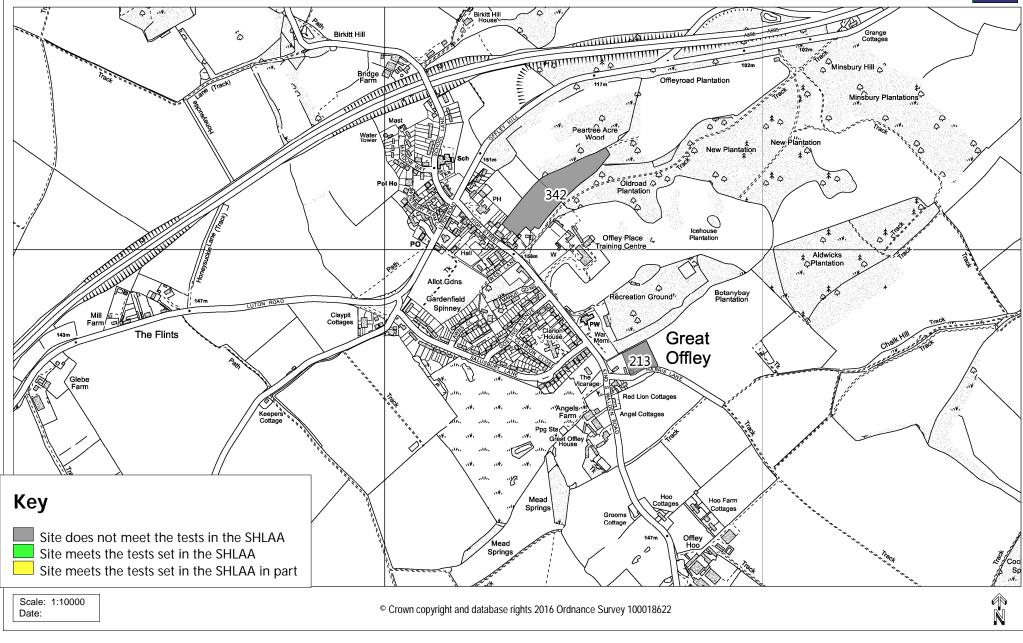
NHDC SHLAA Appendix 5 - East of Luton



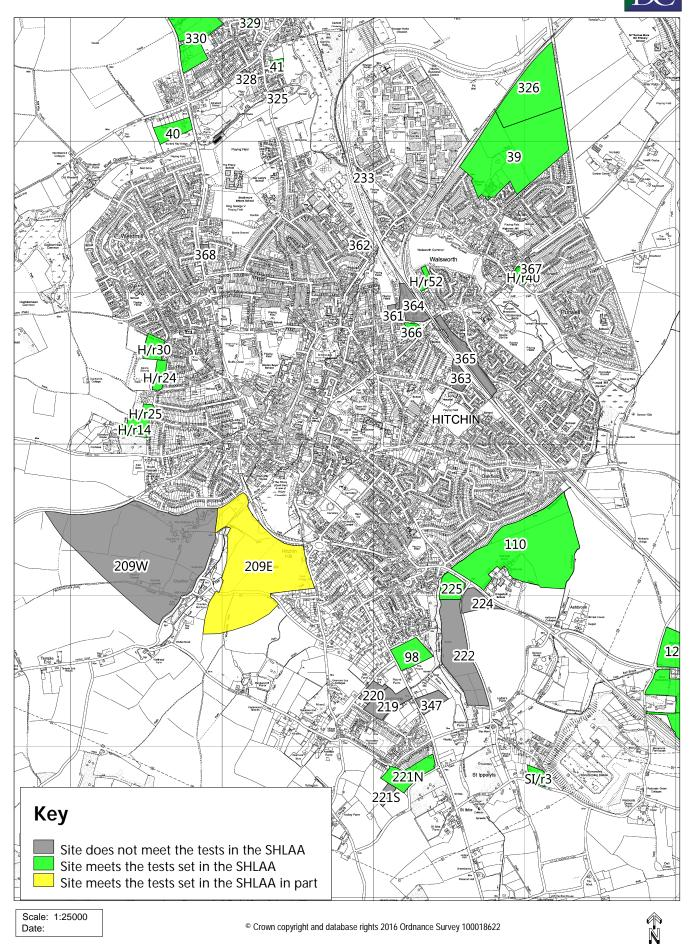




NHDC SHLAA Appendix 5 - Great Offley

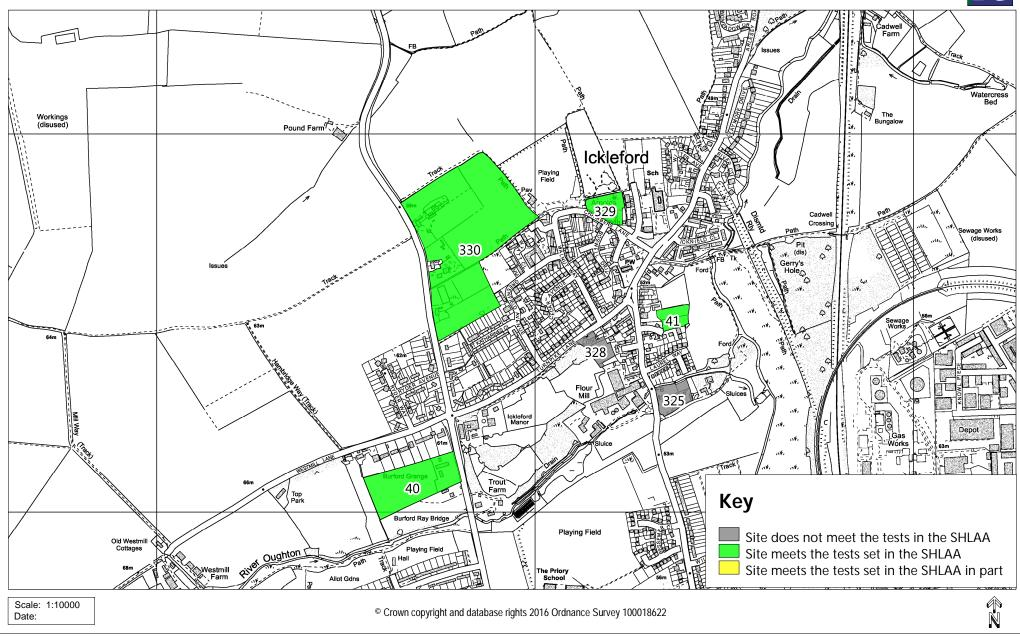


NHDC SHLAA Appendix 5 - Hitchin



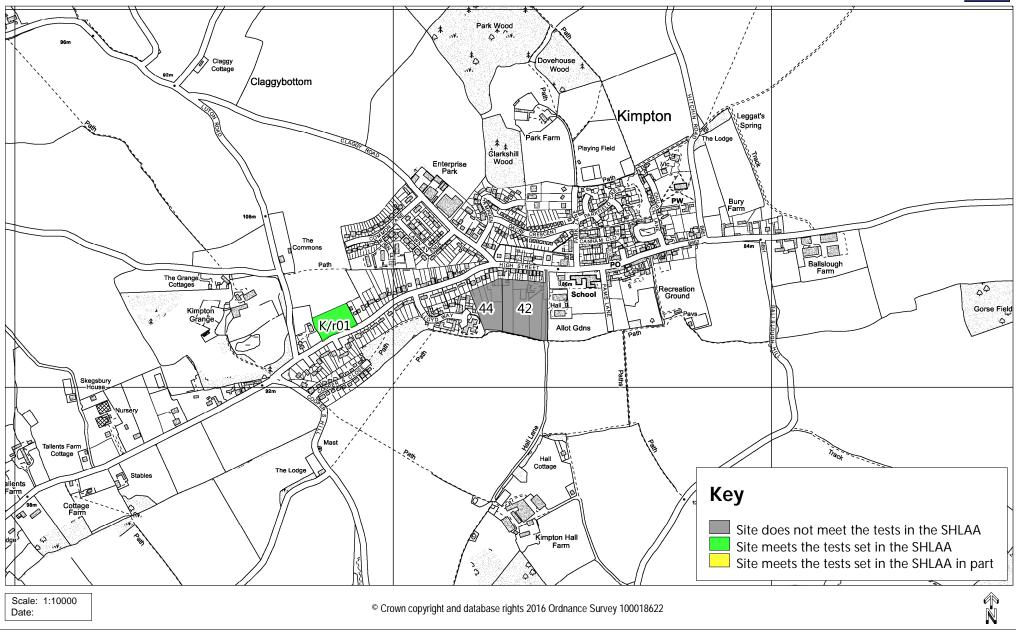


NHDC SHLAA Appendix 5 - Ickleford

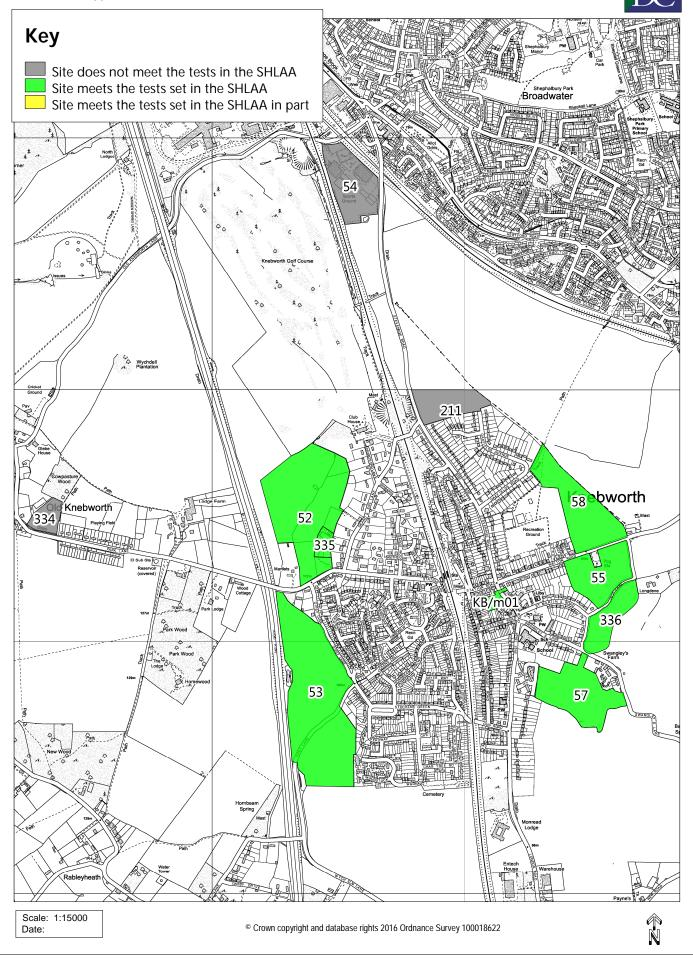




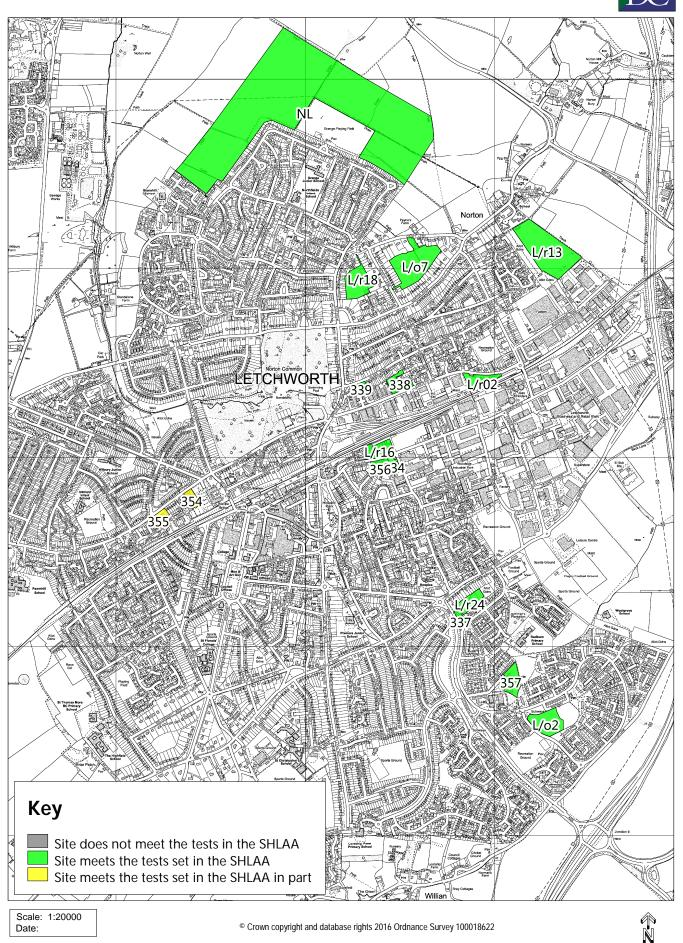
NHDC SHLAA Appendix 5 - Kimpton



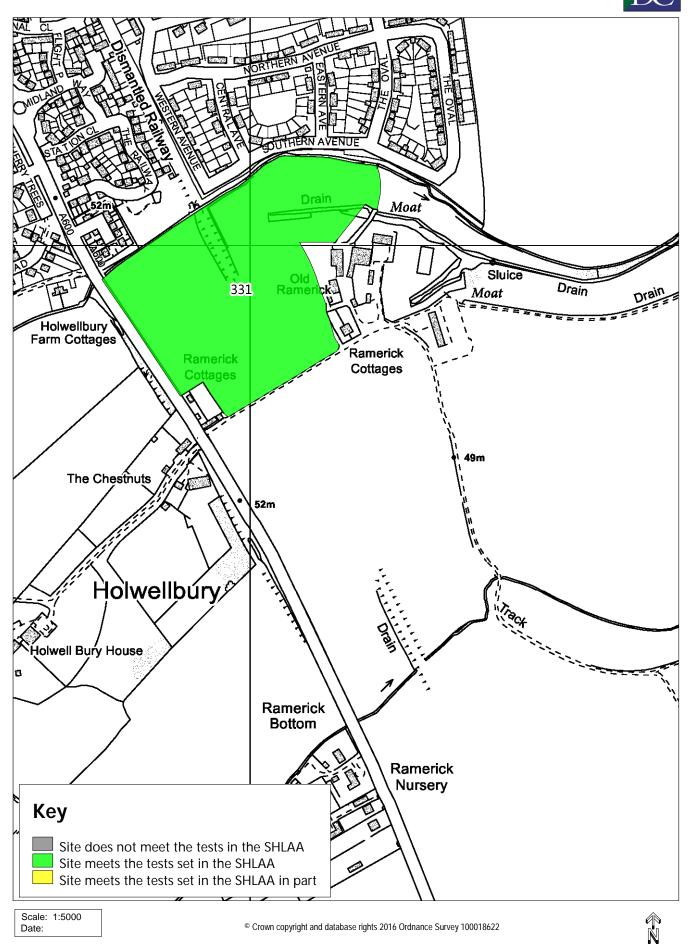
NHDC SHLAA Appendix 5 - Knebworth



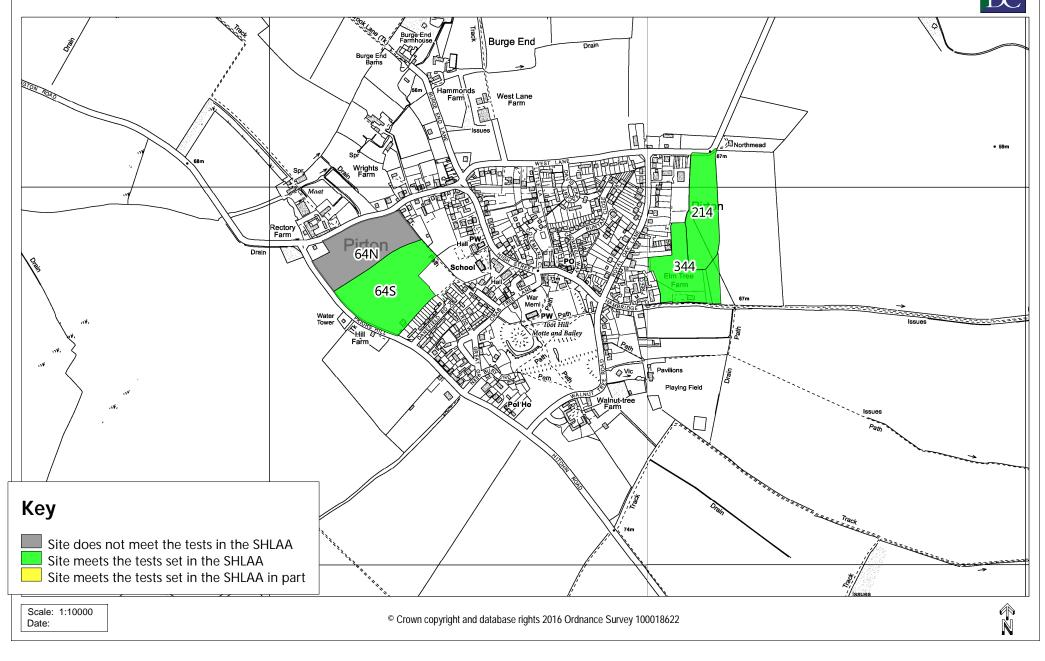
NHDC SHLAA Appendix 5 - Letchworth Garden City



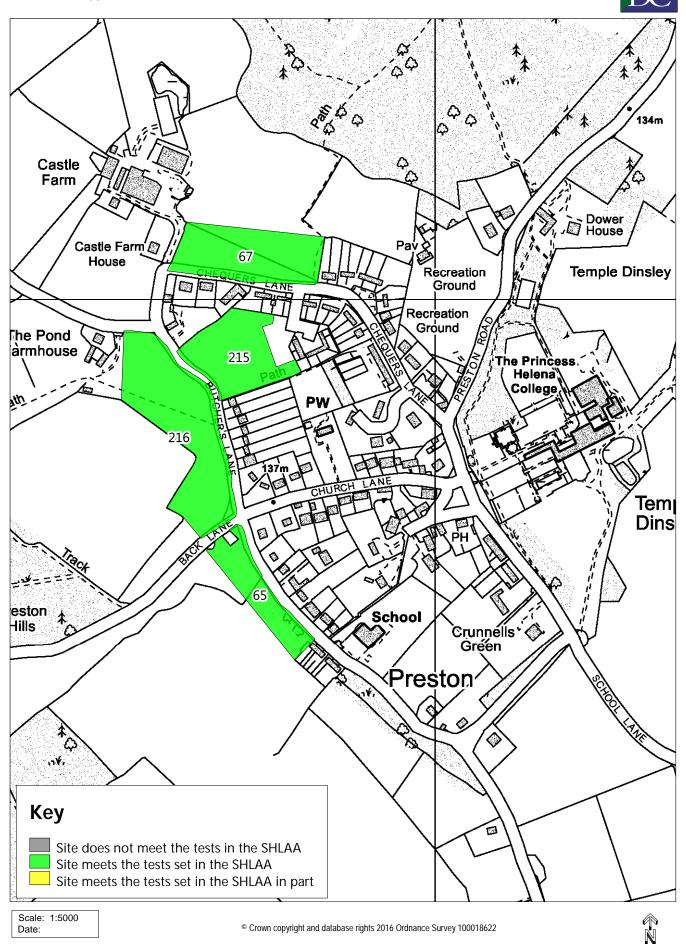
NHDC SHLAA Appendix 5 - Lower Stondon



NHDC SHLAA Appendix 5 - Pirton

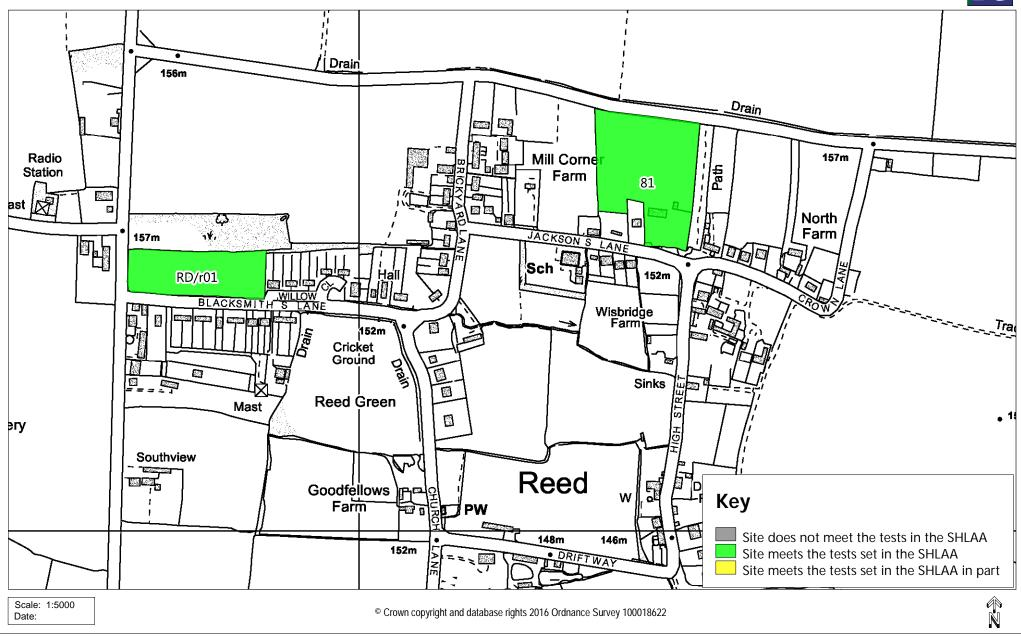


NHDC SHLAA Appendix 5 - Preston



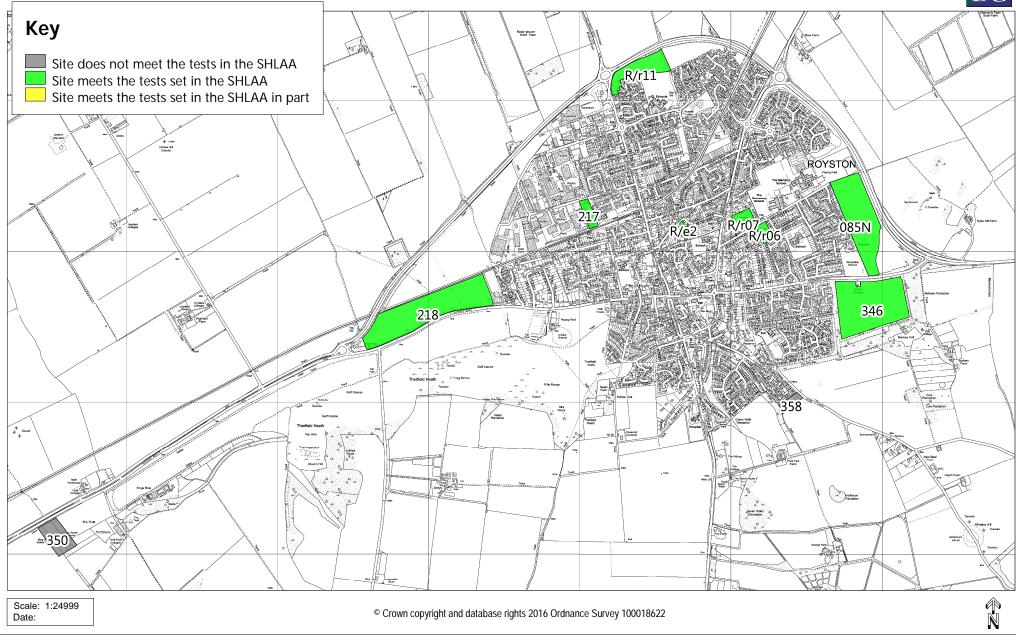


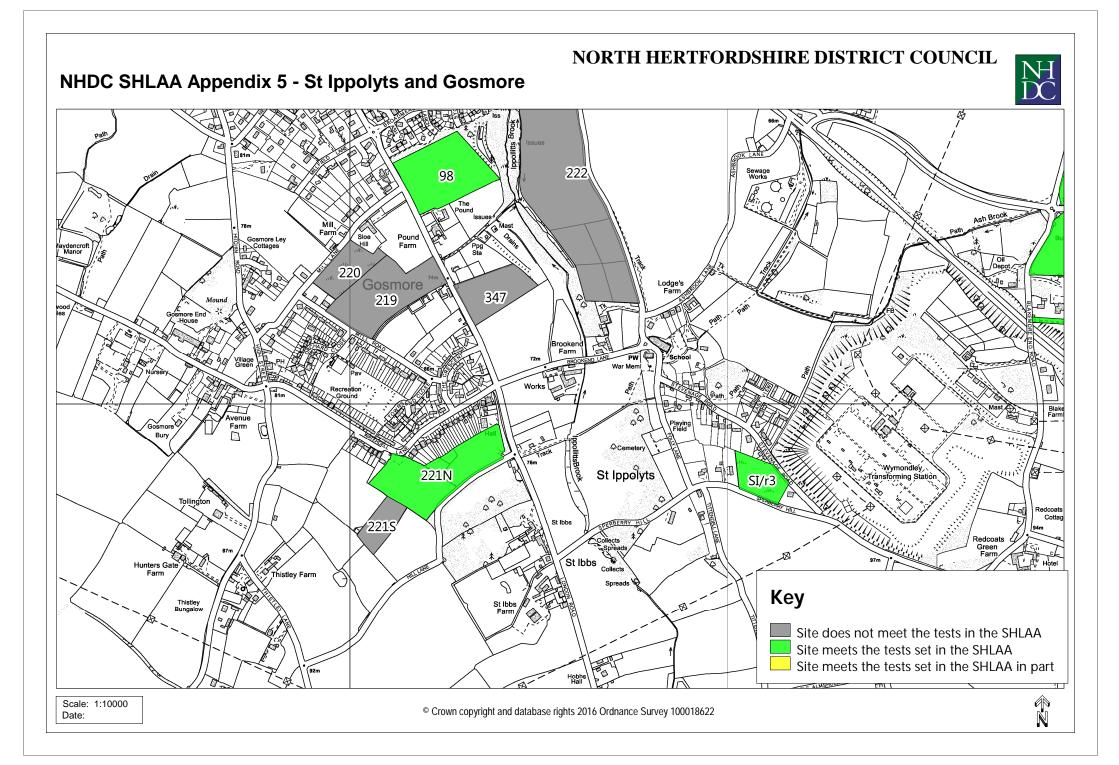
NHDC SHLAA Appendix 5 - Reed





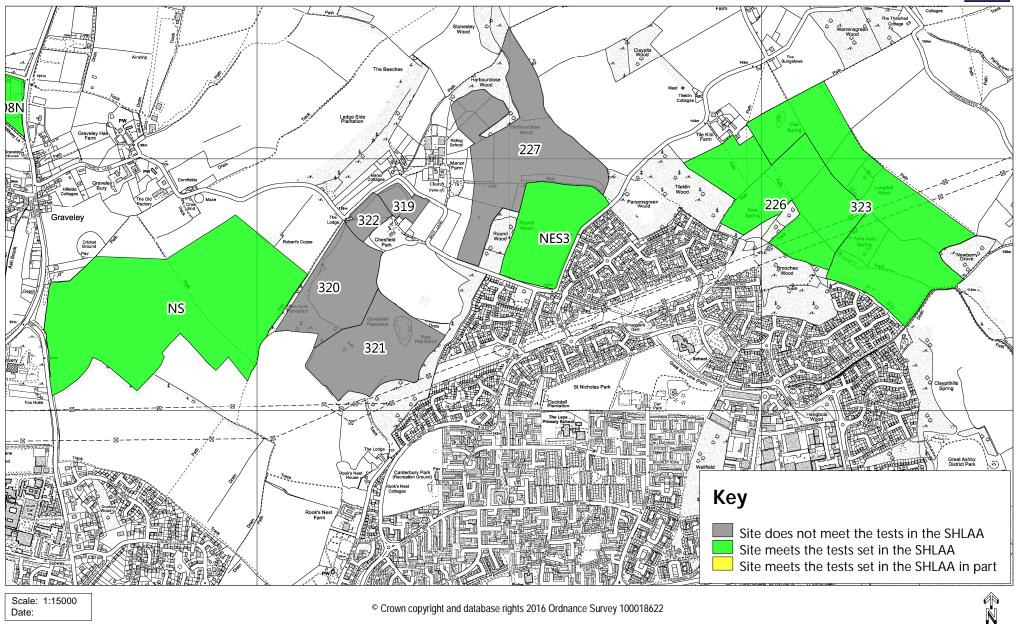
NHDC SHLAA Appendix 5 - Royston



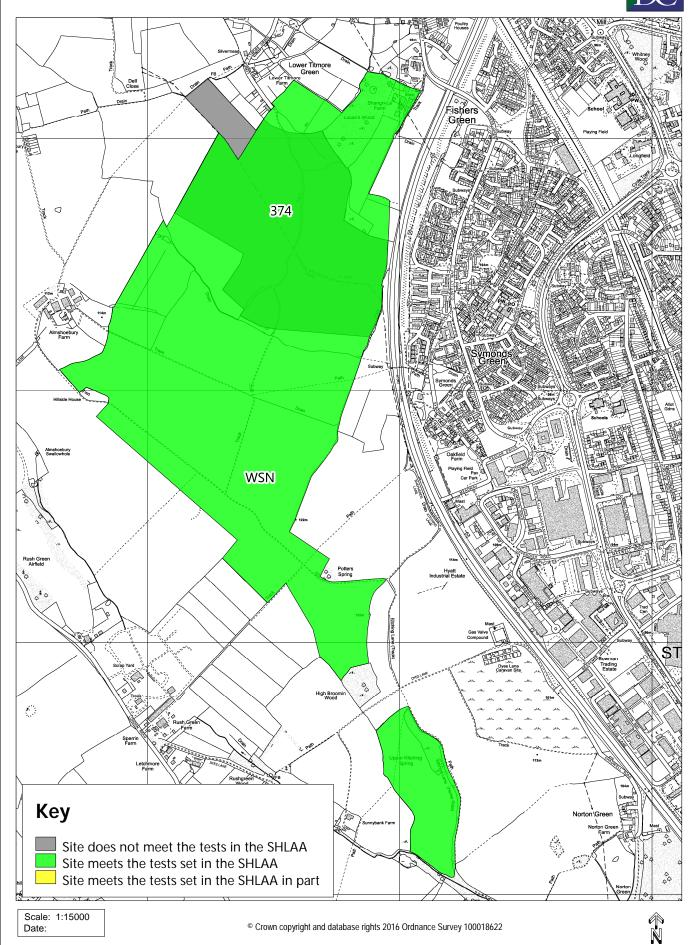


NH DC

NHDC SHLAA Appendix 5 - North and North East Stevenage

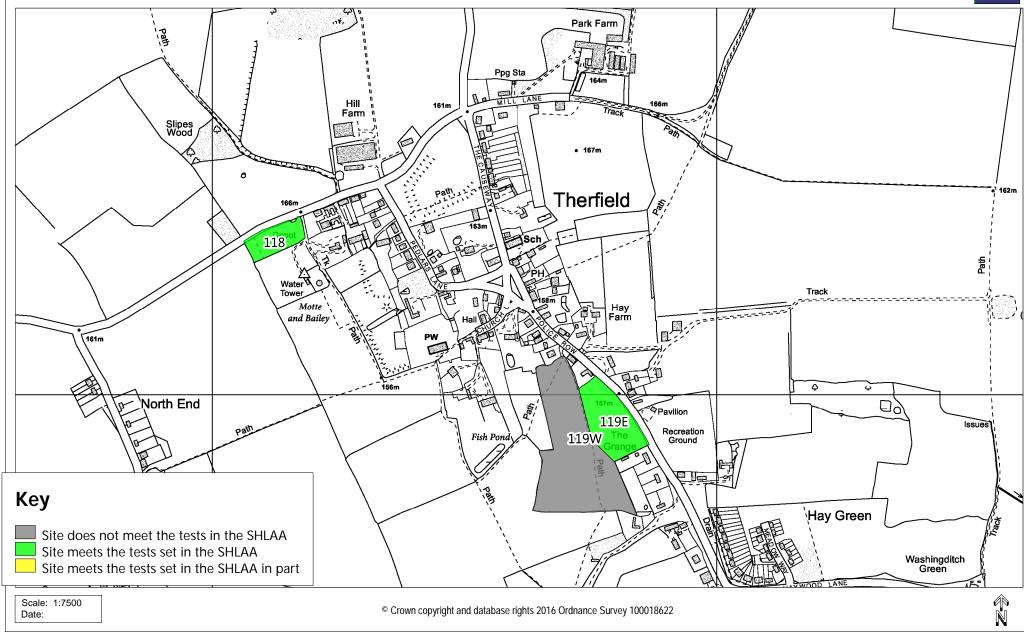


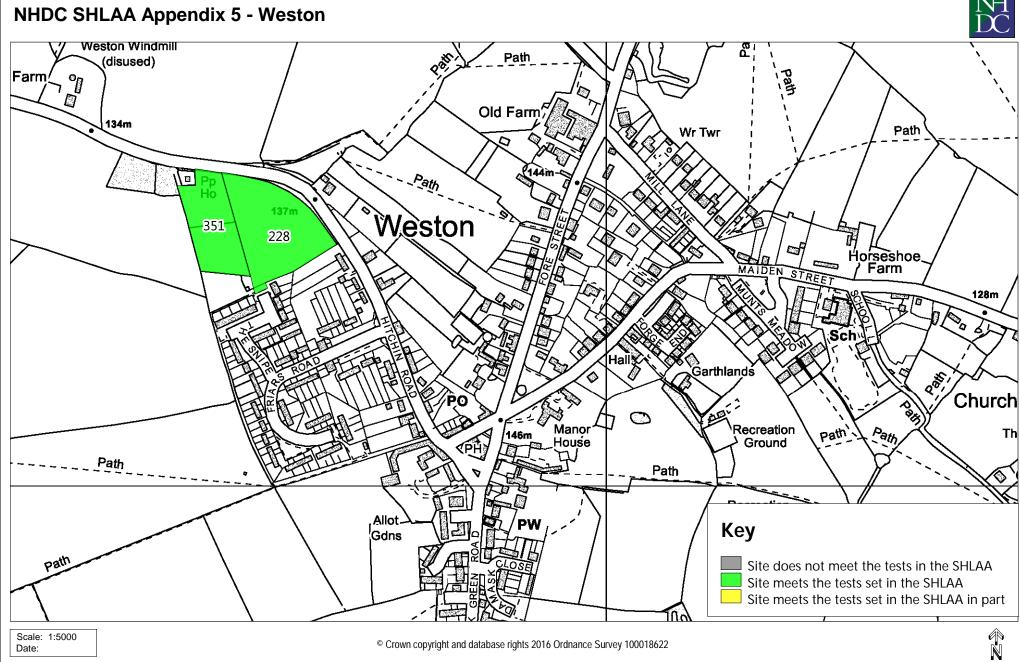
NHDC SHLAA Appendix 5 - West of Stevenage





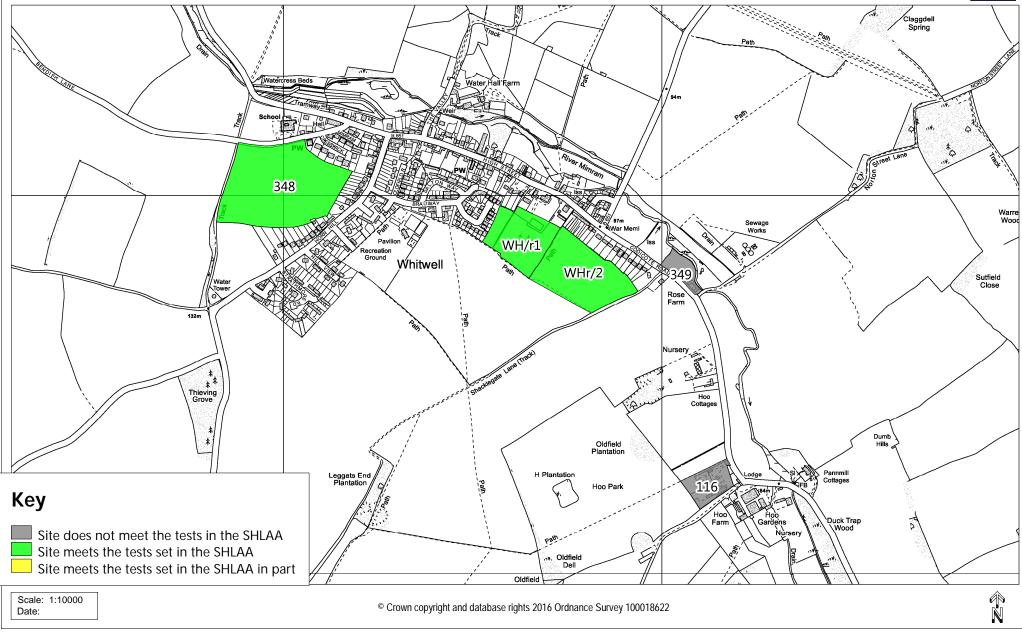
NHDC SHLAA Appendix 5 - Therfield







NHDC SHLAA Appendix 5 - Whitwell



NHDC SHLAA Appendix 5 - Little Wymondley

