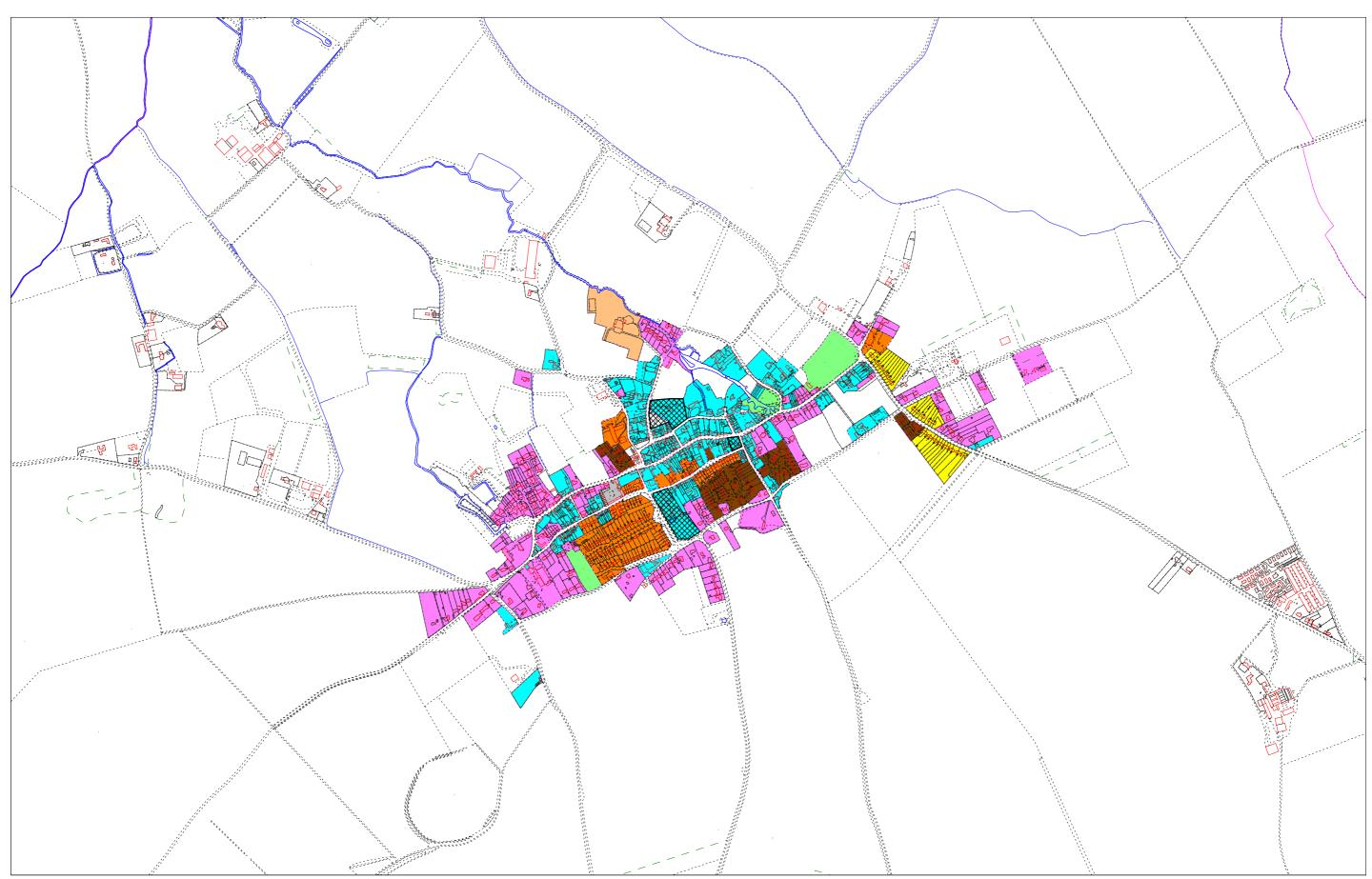
Ashwell



This map is reproduced from Ordnance Survey material with permission of OS on behalf of the Controller of Her Majesty's Stationary Office. Unauthorised reproduction infringes Crown copyrig ht and may lead to prosecution or civil proceedings. North Hertfordshire District Council OS Licence No. 100018622 2010

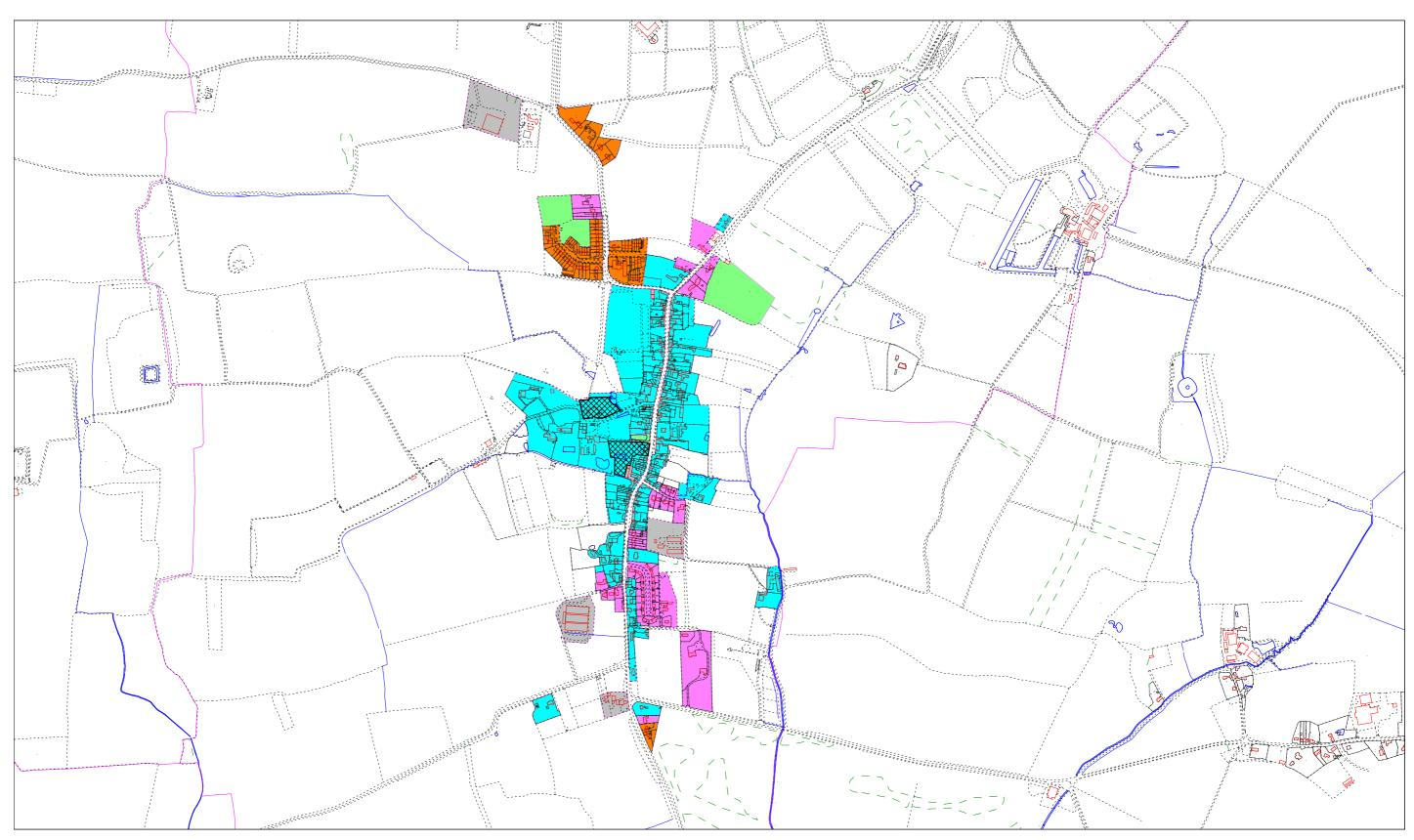
Pre 1st World War
Garden City Suburban
Lower density mixed residential
Semi-rural zone

Higher density post-war
Modern infill
Semi-rural zone
Open space
Employment
Major Estates

ent School and Church

Scale: 1: 10,000

Barkway



This map is reproduced from Ordnance Survey material with permission of OS on behalf of the Controller of Her Majesty's Stationary Office. Unauthorised reproduction infringes Crown copyrig ht and may lead to prosecution or civil proceedings. North Hertfordshire District Council OS Licence No. 100018622 2010

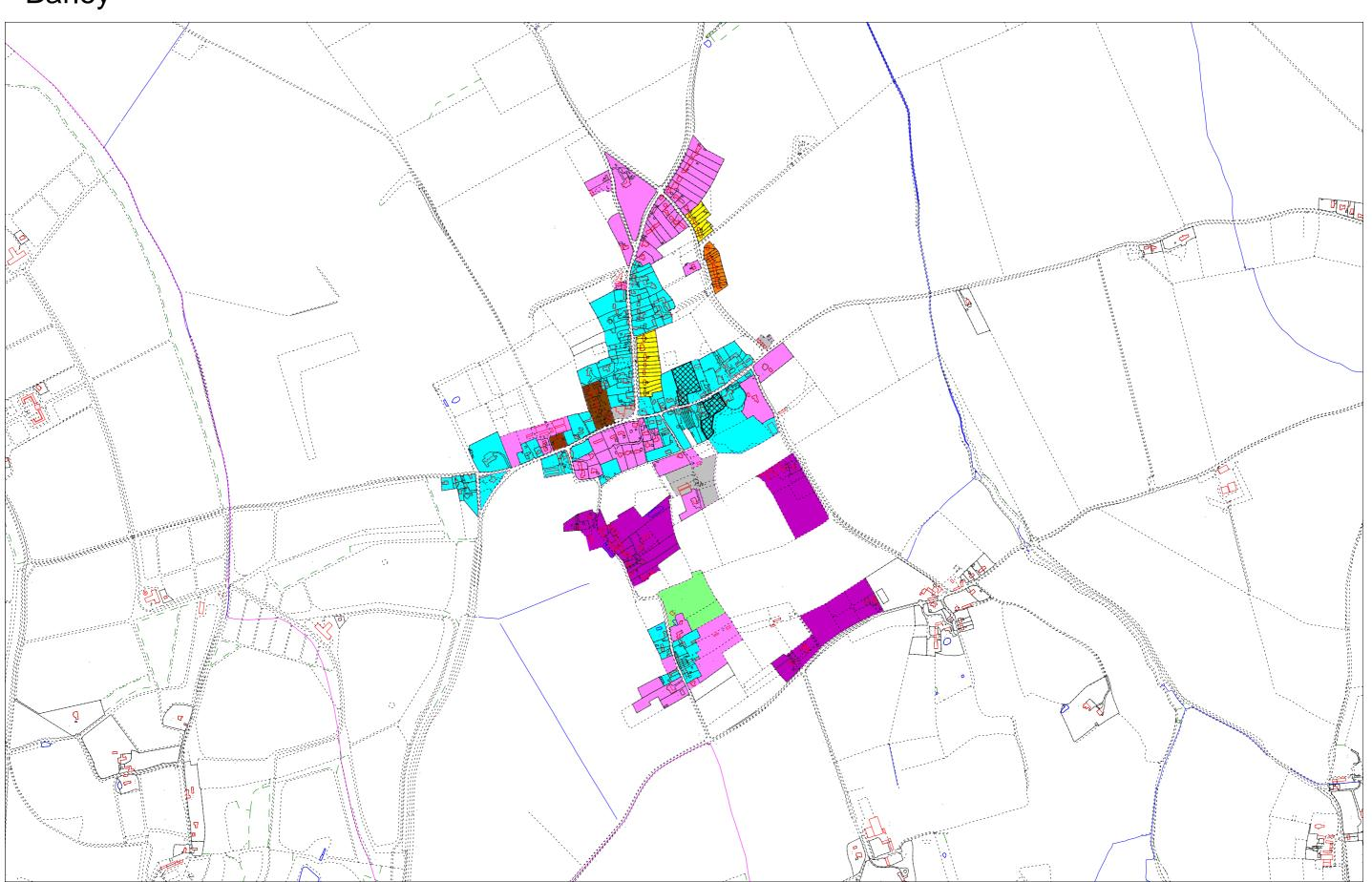
Pre 1st World War Garden City Suburban Lower density mixed residential Semi-rural zone

Higher density post-war 🧧 Open space Modern infill

Employment Major Estates

Scale: 1: 10,000

Barley



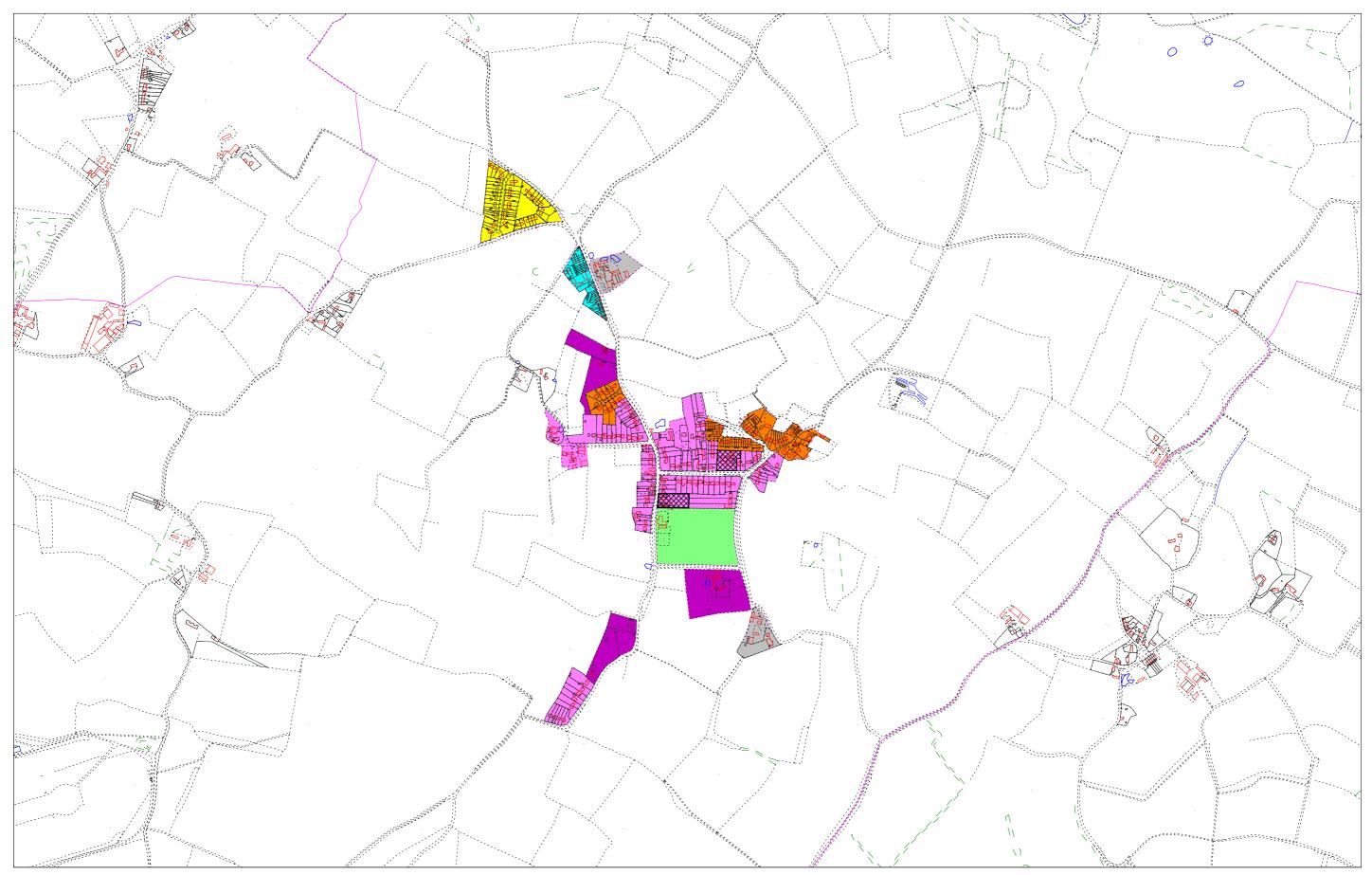
This map is reproduced from Ordnance Survey material with permission of OS on behalf of the Controller of Her Majesty's Stationary Office. Unauthorised reproduction infringes Crown copyrig ht and may lead to prosecution or civil proceedings. North Hertfordshire District Council OS Licence No. 100018622 2010

Pre 1st World War Garden City Suburban Lower density mixed residential Semi-rural zone

Higher density post-war
Modern infill
Semi-rural zone
Open space
Employment
Major Estates

Scale: 1: 10,000

Breachwood Green



This map is reproduced from Ordnance Survey material with permission of OS on behalf of the Controller of Her Majesty's Stationary Office. Unauthorised reproduction infringes Crown copyrig ht and may lead to prosecution or civil proceedings. North Hertfordshire District Council OS Licence No. 100018622 2010

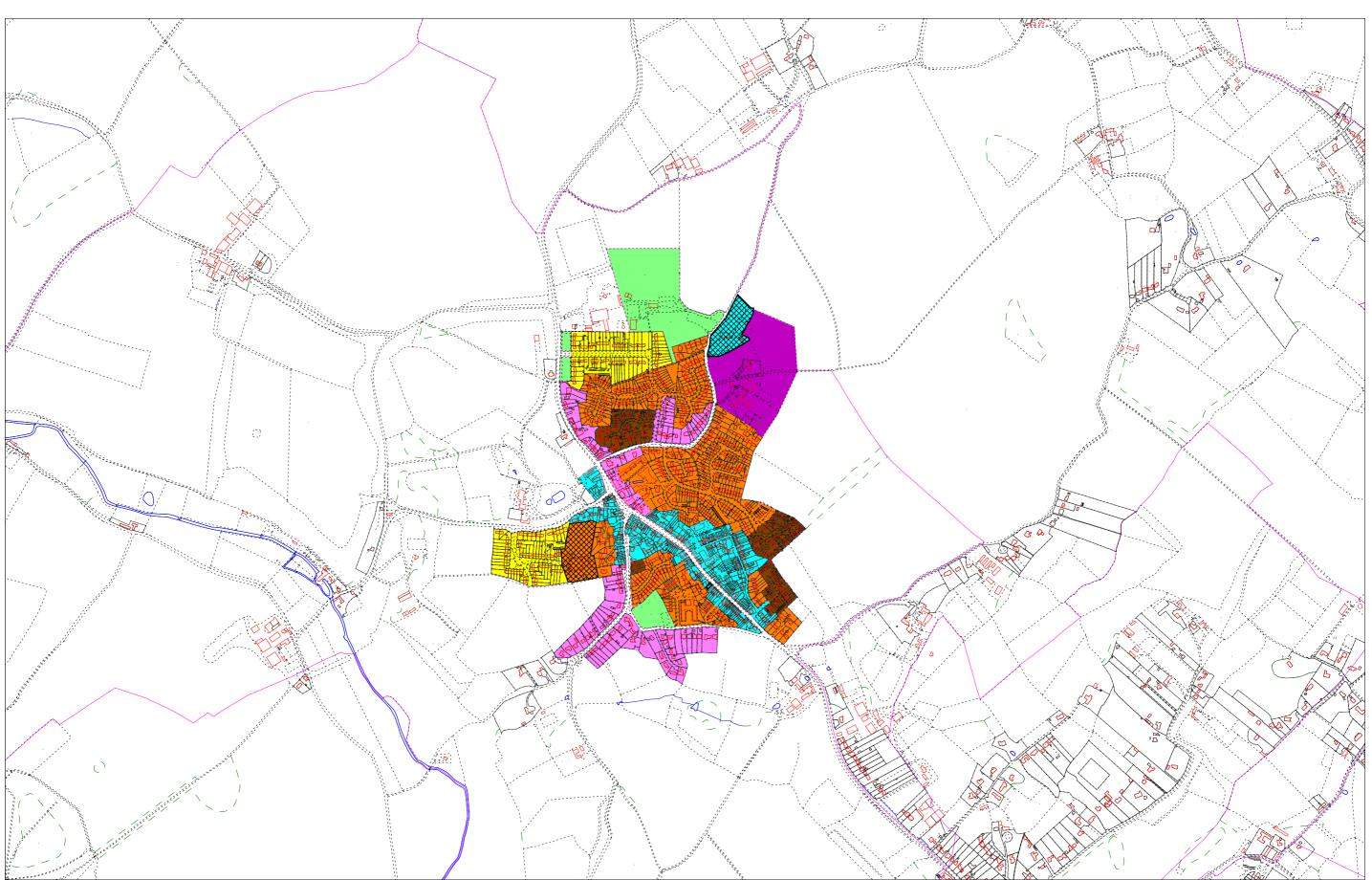
Pre 1st World War
Garden City Suburban
Lower density mixed residential
Semi-rural zone

Higher density post-war
Modern infill
Semi-rural zone
Maior Estates

Open space
Employment
Major Estates

Scale: 1: 10,000

Codicote



This map is reproduced from Ordnance Survey material with permission of OS on behalf of the Controller of Her Majesty's Stationary Office. Unauthorised reproduction infringes Crown copyrig ht and may lead to prosecution or civil proceedings. North Hertfordshire District Council OS Licence No. 100018622 2010

Pre 1st World War Garden City Suburban Lower density mixed residential Semi-rural zone

Higher density post-war
Modern infill
Semi-rural zone
Open space
Employment
Major Estates

Scale: 1: 10,000

Graveley

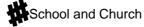


This map is reproduced from Ordnance Survey material with permission of OS on behalf of the Controller of Her Majesty's Stationary Office. Unauthorised reproduction infringes Crown copyrig ht and may lead to prosecution or civil proceedings. North Hertfordshire District Council OS Licence No. 100018622 2010

Pre 1st World War Garden City Suburban Lower density mixed residential Semi-rural zone

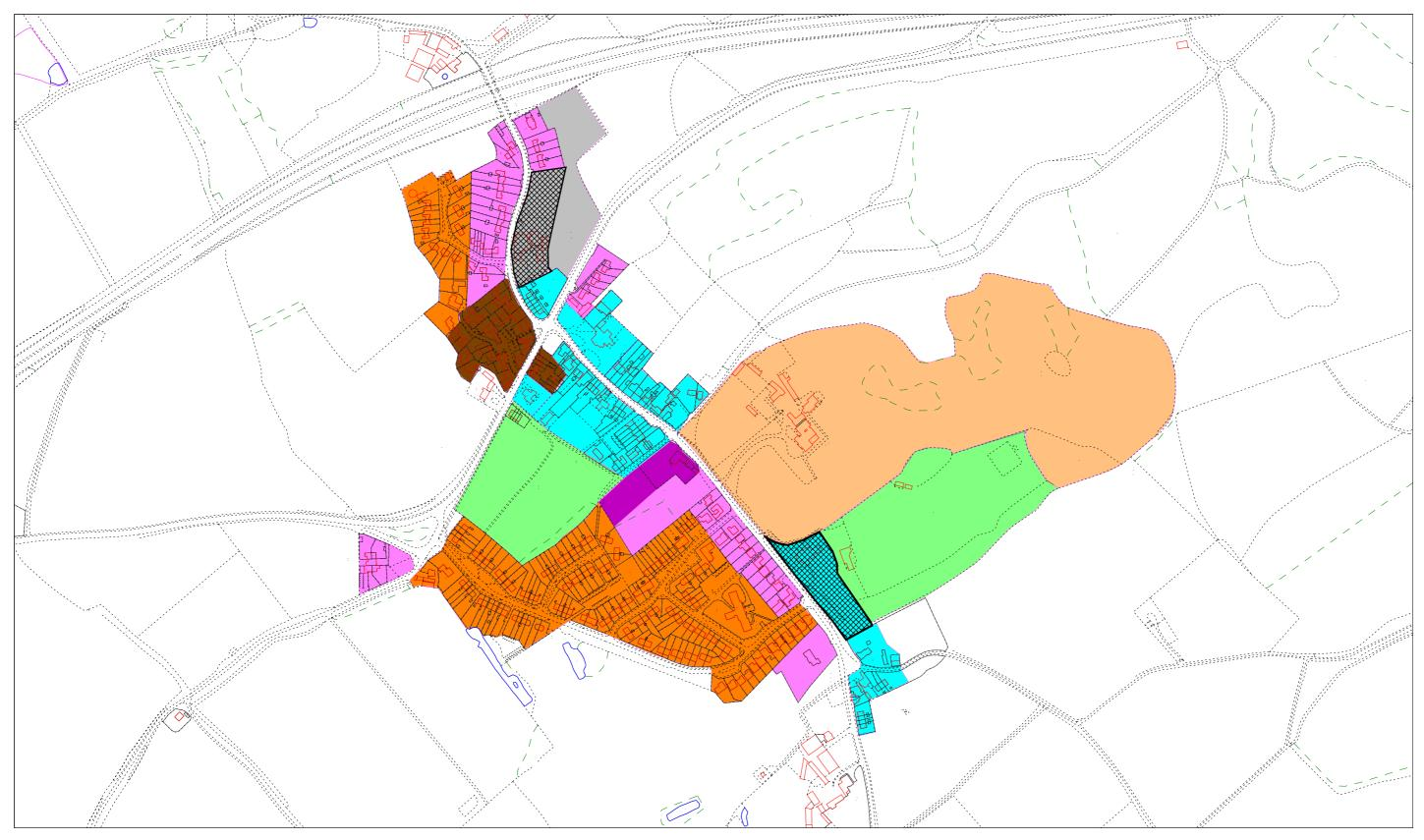
Higher density post-war 🧧 Open space Modern infill

Employment Major Estates



Scale: 1: 5,000

Great Offley



This map is reproduced from Ordnance Survey material with permission of OS on behalf of the Controller of Her Majesty's Stationary Office. Unauthorised reproduction infringes Crown copyrig ht and may lead to prosecution or civil proceedings. North Hertfordshire District Council OS Licence No. 100018622 2010

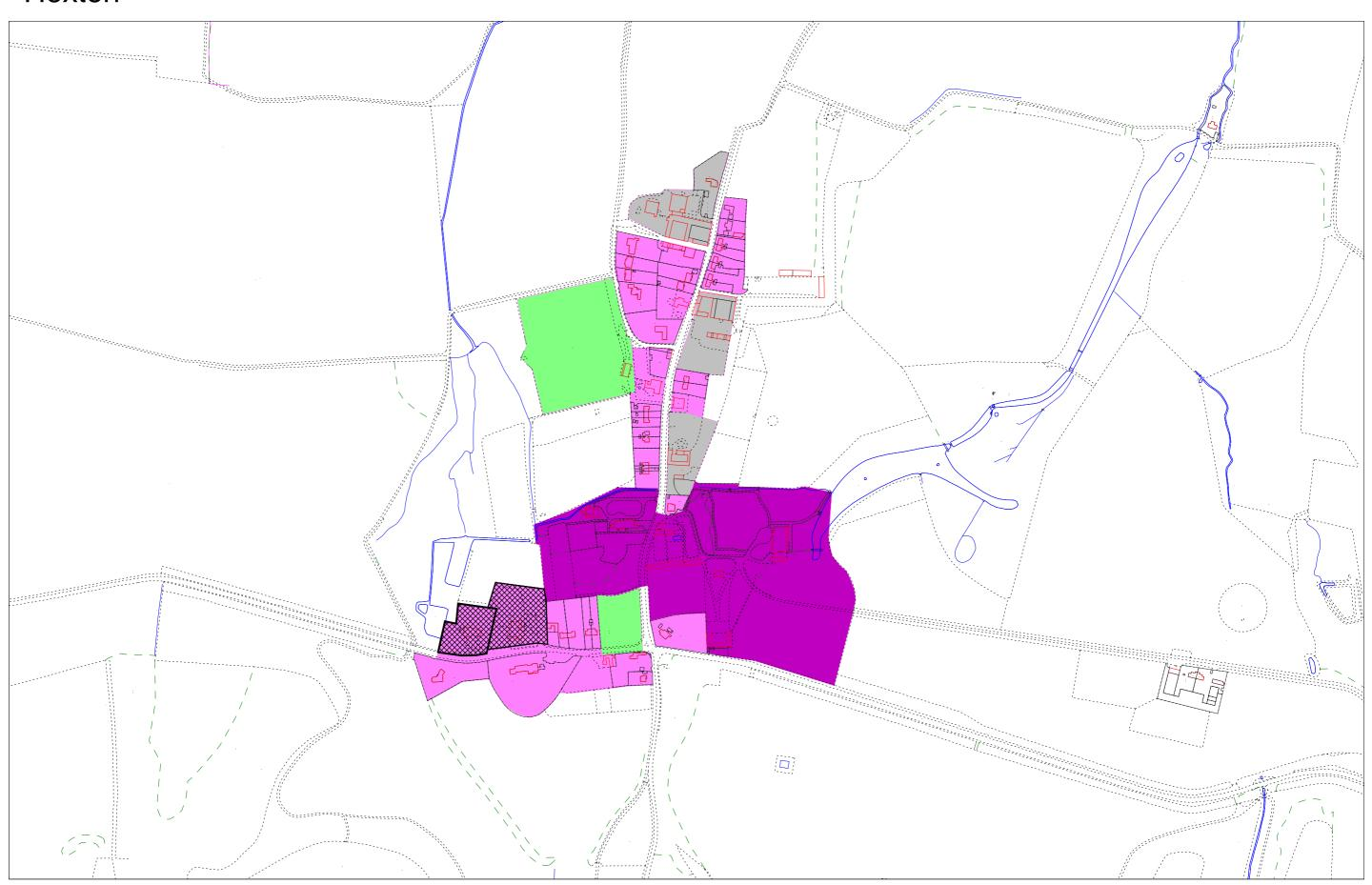
Pre 1st World War Garden City Suburban Modern infill

Higher density post-war 📕 Open space Modern infill

Employment Major Estates

Scale: 1: 5,000

Hexton



This map is reproduced from Ordnance Survey material with permission of OS on behalf of the Controller of Her Majesty's Stationary Office. Unauthorised reproduction infringes Crown copyrig ht and may lead to prosecution or civil proceedings. North Hertfordshire District Council OS Licence No. 100018622 2010

Pre 1st World War Garden City Suburban Lower density mixed residential Semi-rural zone

Higher density post-war 📕 Open space Modern infill

Employment Major Estates

Scale: 1: 5,000



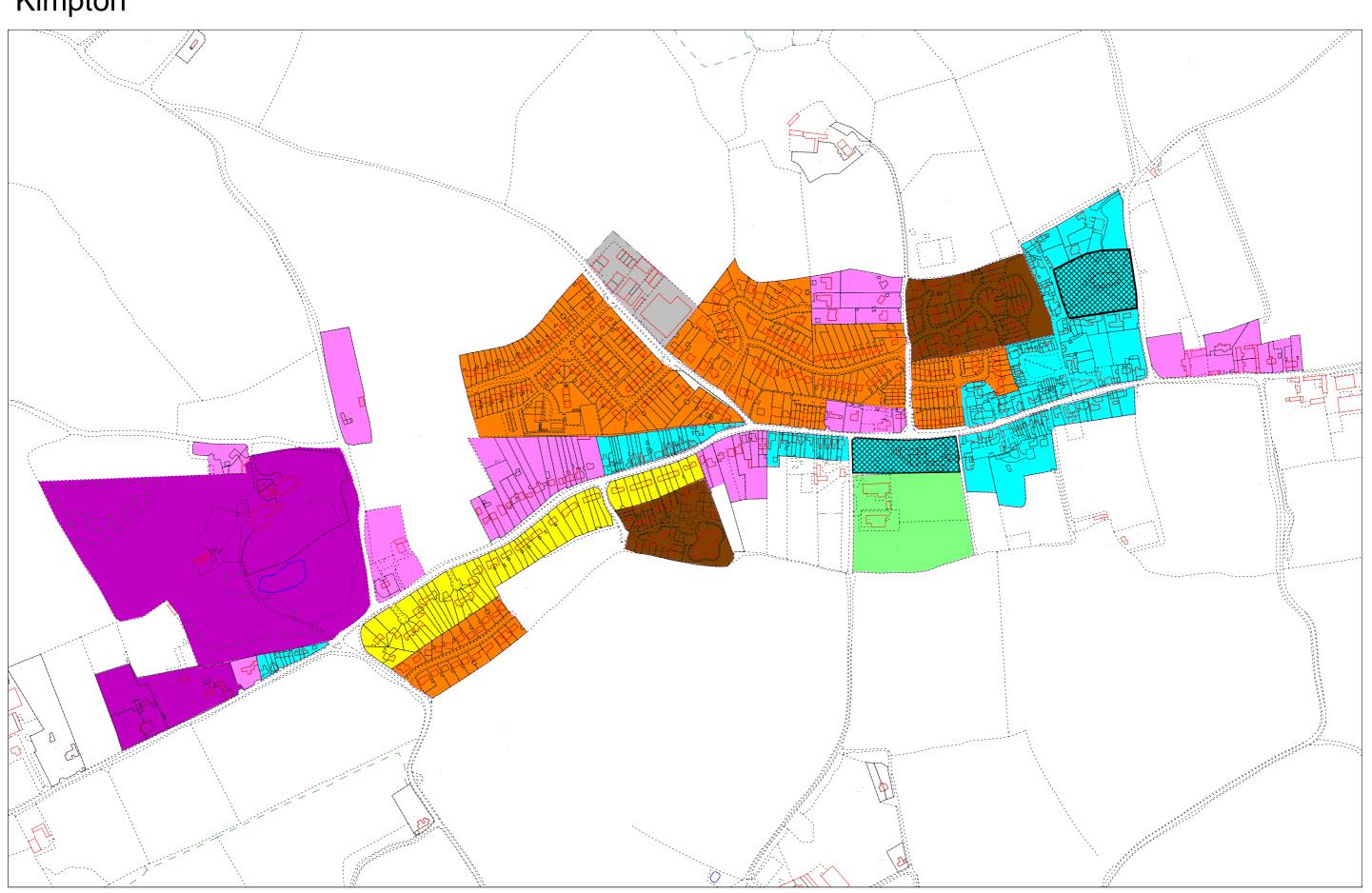
This map is reproduced from Ordnance Survey material with permission of OS on behalf of the Controller of Her Majesty's Stationary Office. Unauthorised reproduction infringes Crown copyrig ht and may lead to prosecution or civil proceedings. North Hertfordshire District Council OS Licence No. 100018622 2010

Pre 1st World War Garden City Suburban Lower density mixed residential Semi-rural zone

Higher density post-war
Modern infill
Semi-rural zone
Open space
Employment
Major Estates

Scale: 1: 10,000

Kimpton



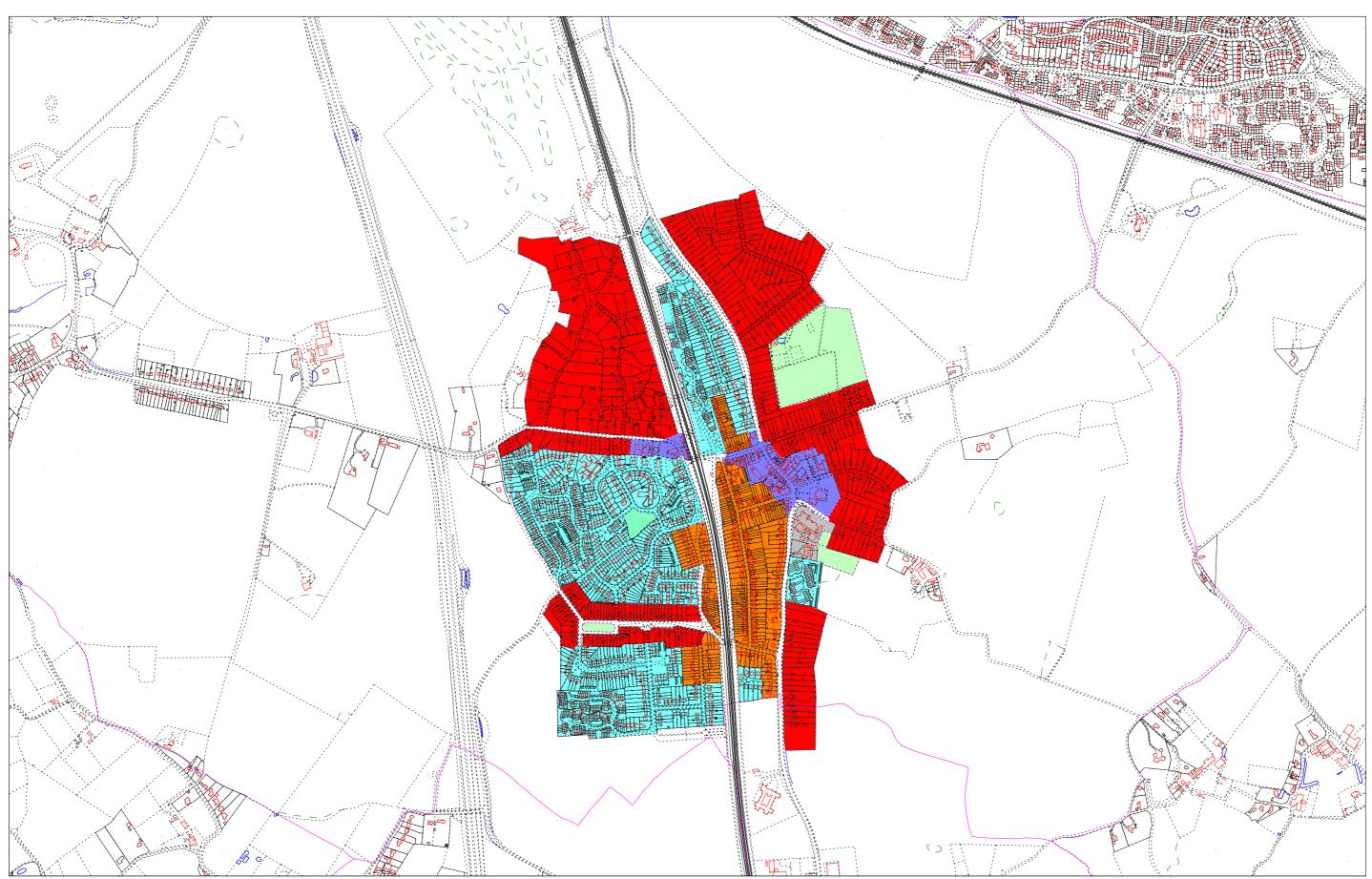
This map is reproduced from Ordnance Survey material with permission of OS on behalf of the Controller of Her Majesty's Stationary Office. Unauthorised reproduction infringes Crown copyrig ht and may lead to prosecution or civil proceedings. North Hertfordshire District Council OS Licence No. 100018622 2010

Pre 1st World War Garden City Suburban Lower density mixed residential Semi-rural zone

Higher density post-war
Modern infill
Semi-rural zone
Open space
Employment
Major Estates

Scale: 1: 5,000

Knebworth

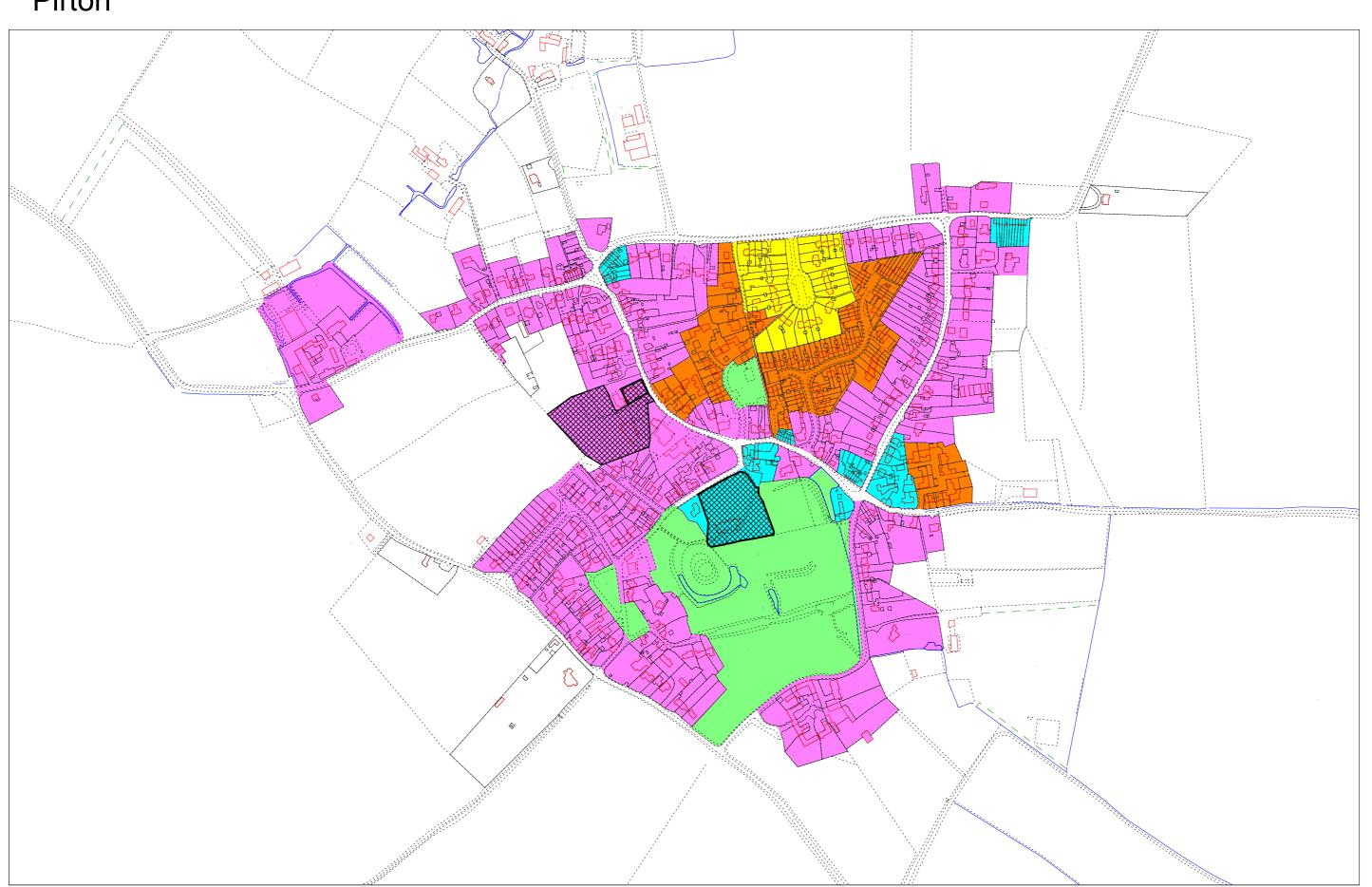


This map is reproduced from Ordnance Survey material with permission of OS on behalf of the Controller of Her Majesty's Stationary Office. Unauthorised reproduction infringes Crown copyrig ht and may lead to prosecution or civil proceedings. North Hertfordshire District Council OS Licence No. 100018622 2010

Village centre (Knebworth only) Historic inner zone (Knebworth only)
Semi-rural zone (Knebworth only)
Local Amenities (Knebworth Only) Semi-rural zone (Knebworth only)

Scale: 1: 10,000 Post-war suburban zone (Knebworth Only)

Pirton



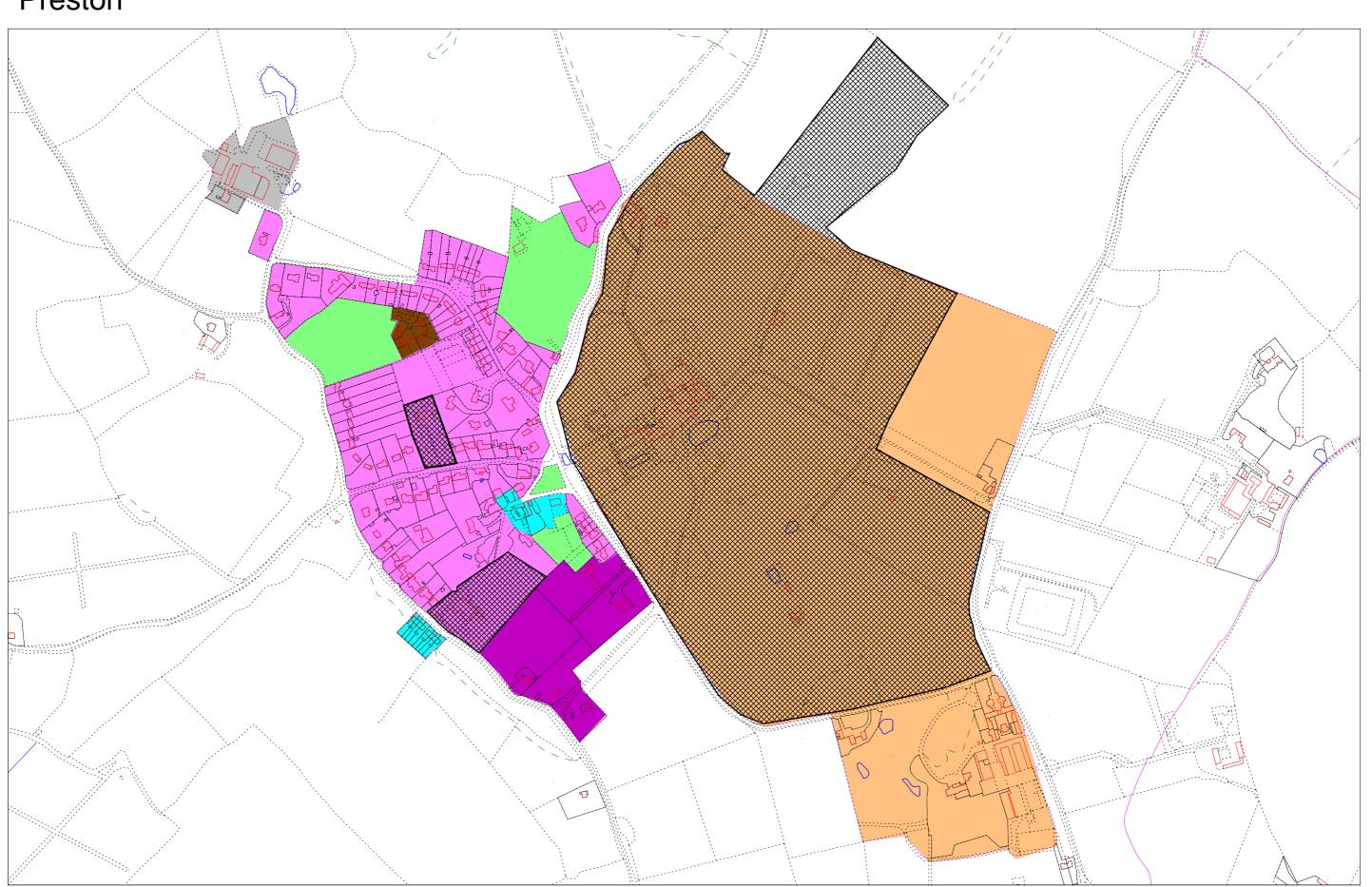
This map is reproduced from Ordnance Survey material with permission of OS on behalf of the Controller of Her Majesty's Stationary Office. Unauthorised reproduction infringes Crown copyrig ht and may lead to prosecution or civil proceedings. North Hertfordshire District Council OS Licence No. 100018622 2010

Pre 1st World War Garden City Suburban Lower density mixed residential Semi-rural zone

Higher density post-war
Modern infill
Semi-rural zone
Open space
Employment
Major Estates

Scale: 1: 5,000

Preston



This map is reproduced from Ordnance Survey material with permission of OS on behalf of the Controller of Her Majesty's Stationary Office. Unauthorised reproduction infringes Crown copyrig ht and may lead to prosecution or civil proceedings. North Hertfordshire District Council OS Licence No. 100018622 2010

Pre 1st World War Garden City Suburban Lower density mixed residential Semi-rural zone

Higher density post-war
Modern infill
Semi-rural zone
Open space
Employment
Major Estates

Scale: 1: 5,000

Reed

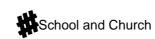


This map is reproduced from Ordnance Survey material with permission of OS on behalf of the Controller of Her Majesty's Stationary Office. Unauthorised reproduction infringes Crown copyrig ht and may lead to prosecution or civil proceedings. North Hertfordshire District Council OS Licence No. 100018622 2010

Pre 1st World War Garden City Suburban Lower density mixed residential Semi-rural zone

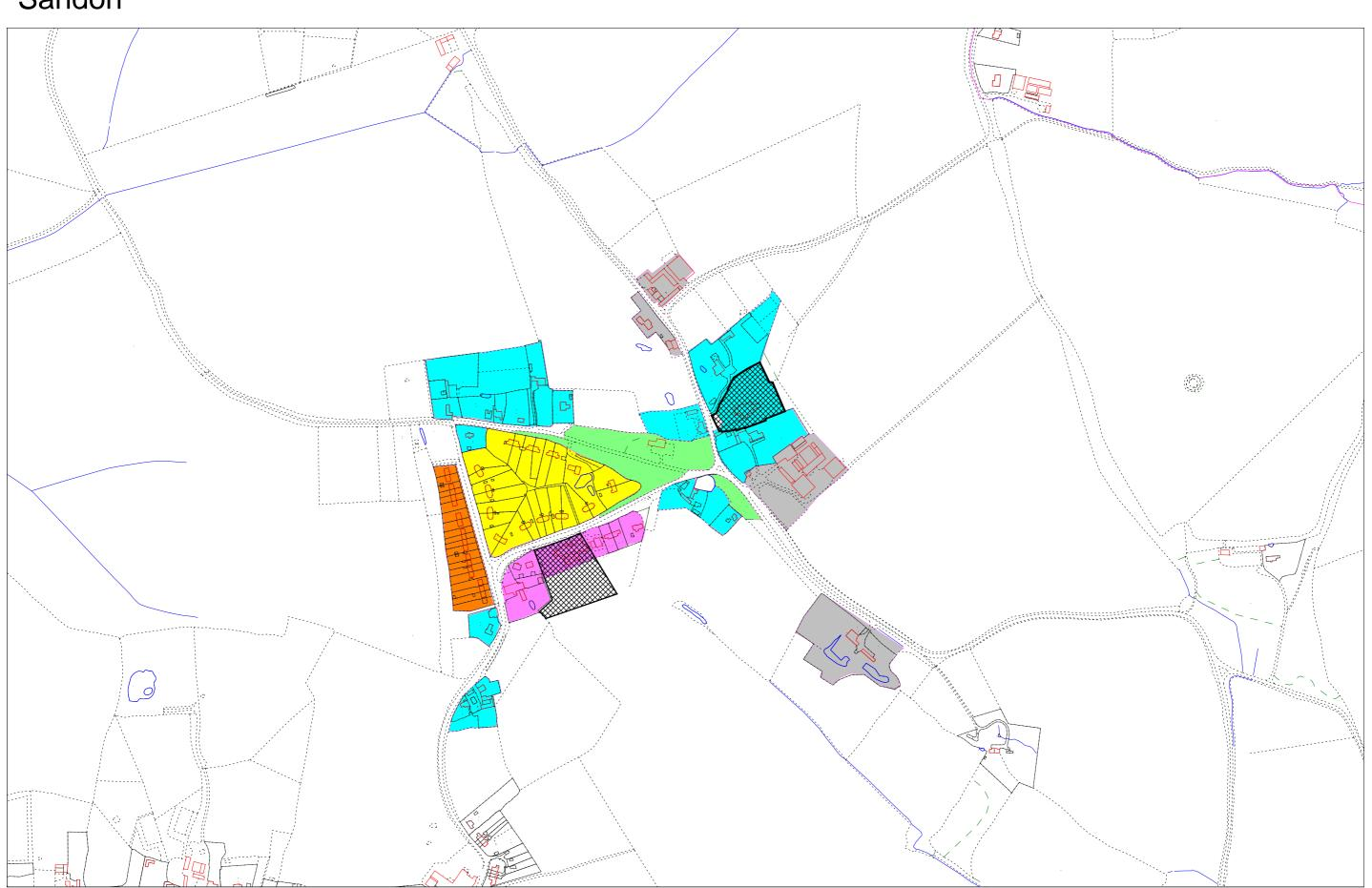
Higher density post-war 📕 Open space Modern infill

Employment Major Estates



Scale: 1: 5,000

Sandon



This map is reproduced from Ordnance Survey material with permission of OS on behalf of the Controller of Her Majesty's Stationary Office. Unauthorised reproduction infringes Crown copyrig ht and may lead to prosecution or civil proceedings. North Hertfordshire District Council OS Licence No. 100018622 2010

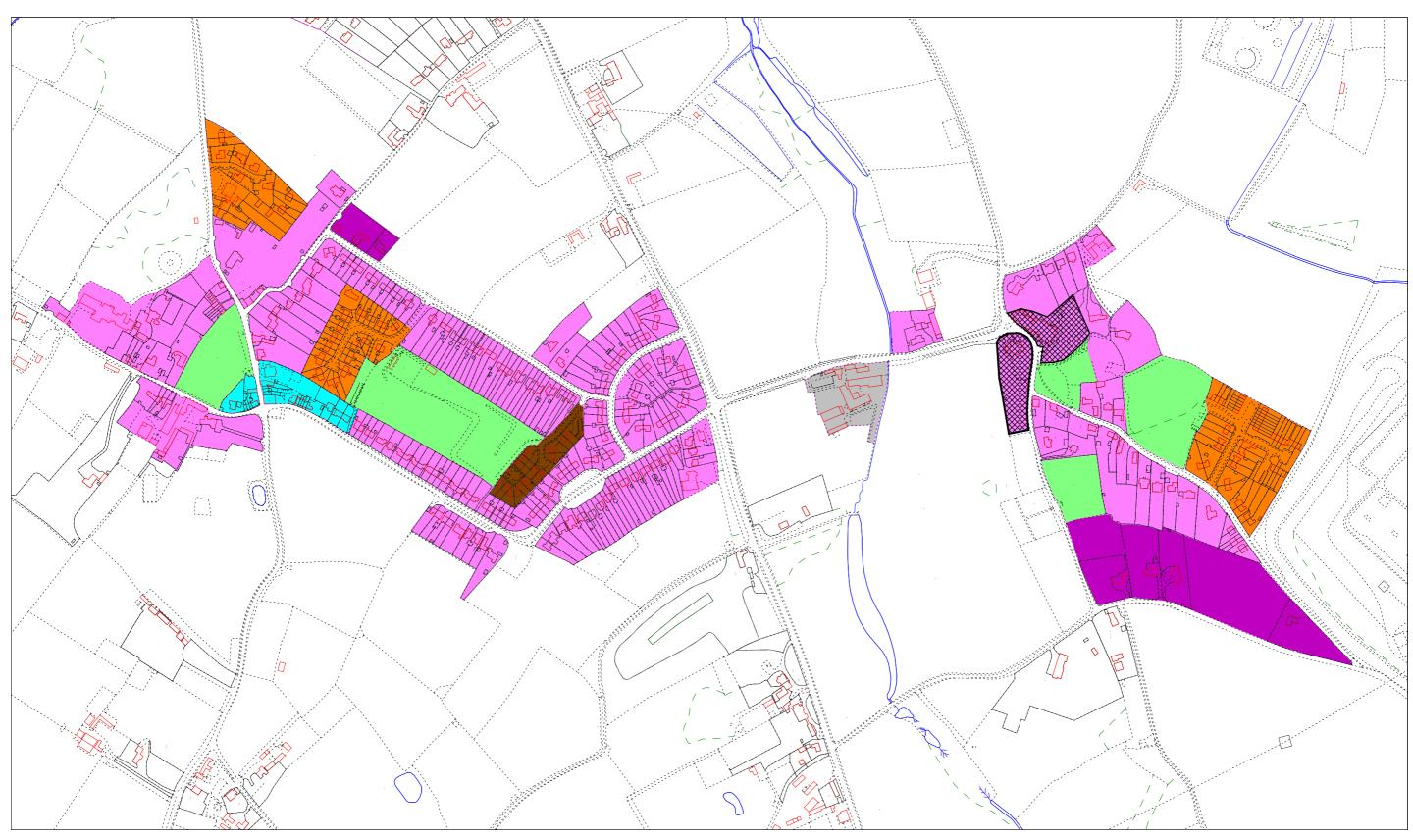
Pre 1st World War Garden City Suburban Lower density mixed residential Semi-rural zone

Higher density post-war 🧧 Open space Modern infill

Employment Major Estates

Scale: 1: 5,000

St. Ippolyts



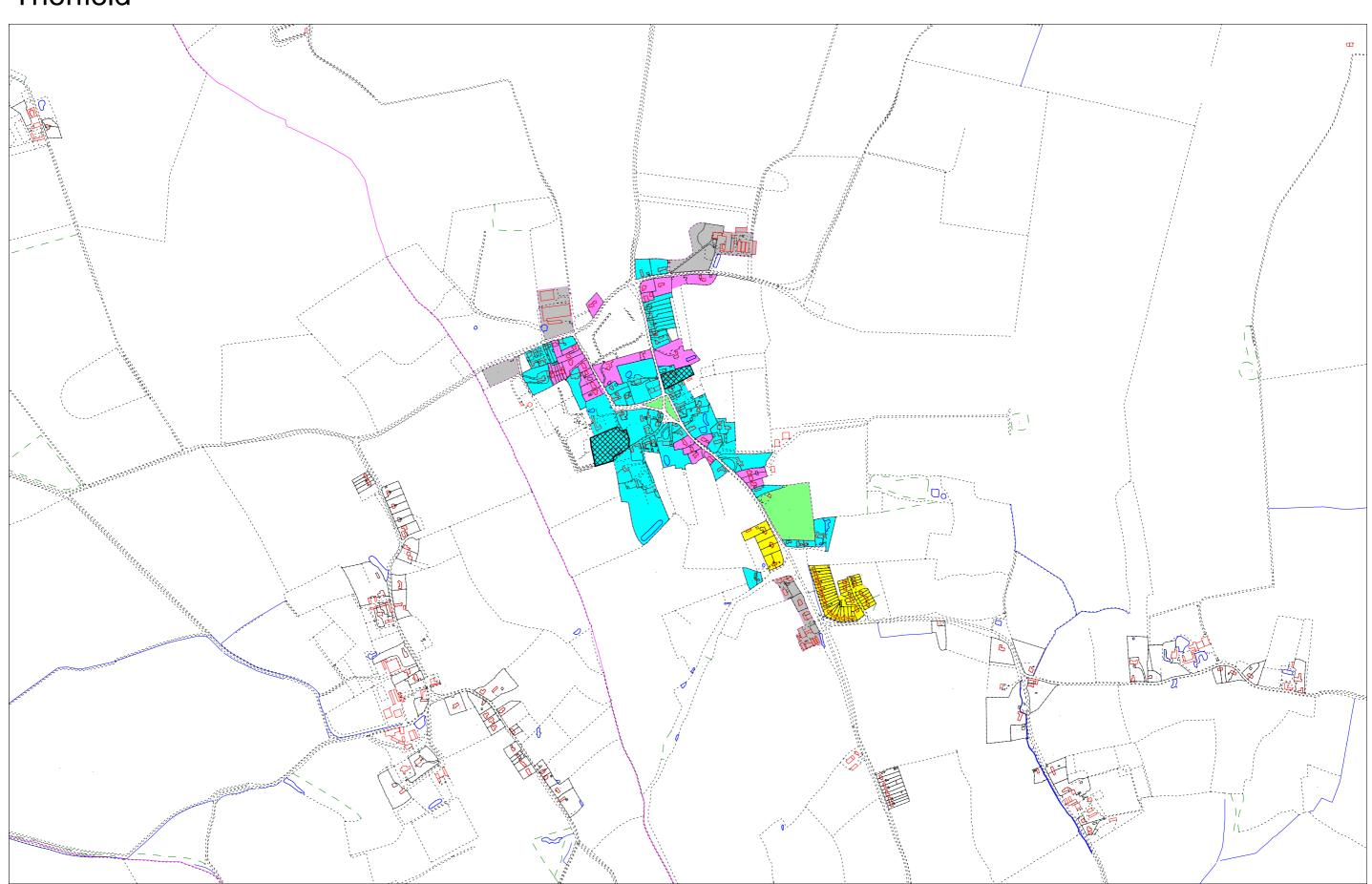
This map is reproduced from Ordnance Survey material with permission of OS on behalf of the Controller of Her Majesty's Stationary Office. Unauthorised reproduction infringes Crown copyrig ht and may lead to prosecution or civil proceedings. North Hertfordshire District Council OS Licence No. 100018622 2010

Pre 1st World War Garden City Suburban Lower density mixed residential Semi-rural zone

Higher density post-war
Modern infill
Semi-rural zone
Open space
Employment
Major Estates

Scale: 1: 5,000

Therfield



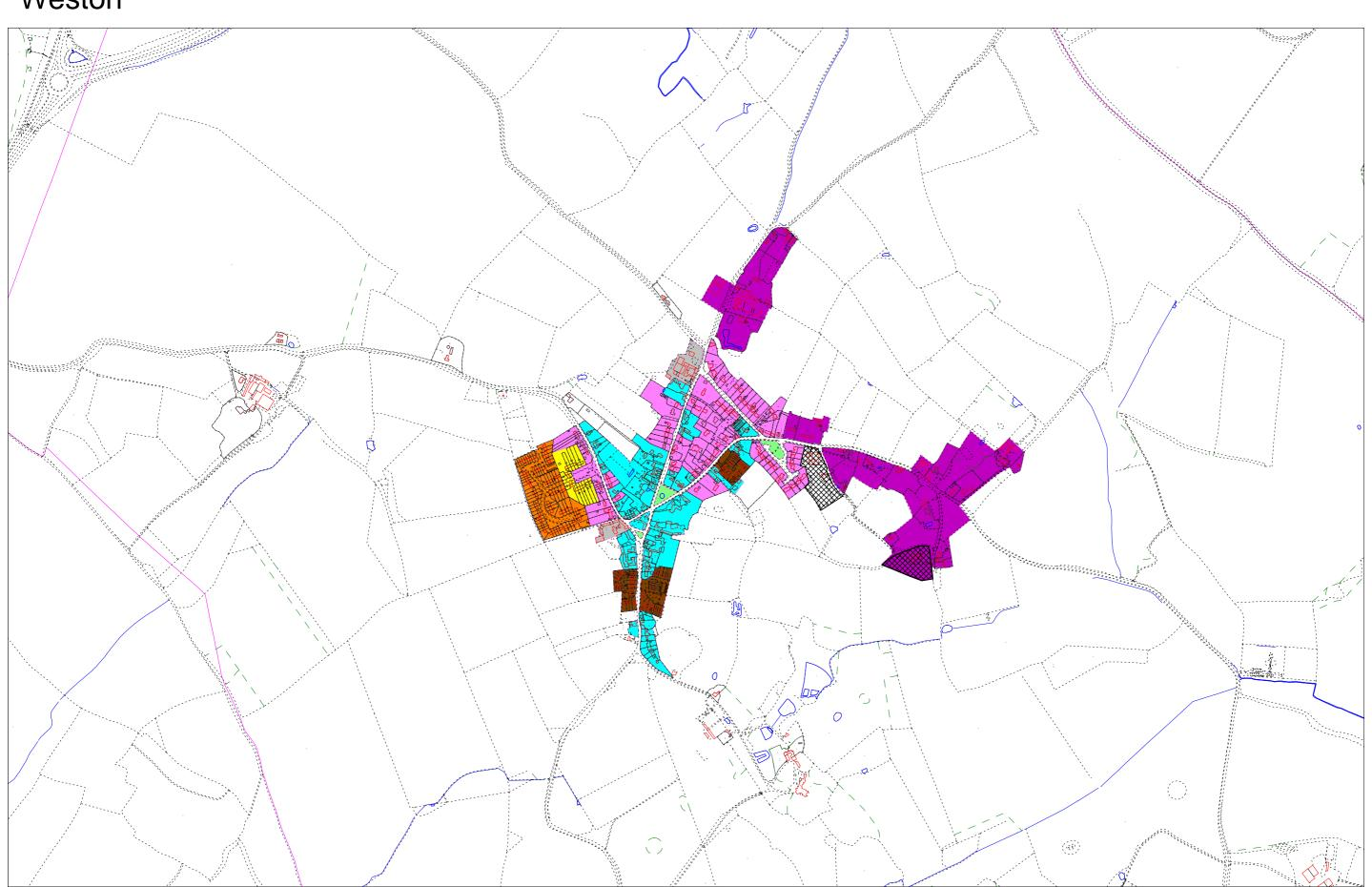
This map is reproduced from Ordnance Survey material with permission of OS on behalf of the Controller of Her Majesty's Stationary Office. Unauthorised reproduction infringes Crown copyrig ht and may lead to prosecution or civil proceedings. North Hertfordshire District Council OS Licence No. 100018622 2010

Pre 1st World War Garden City Suburban Lower density mixed residential Semi-rural zone

Higher density post-war
Modern infill
Semi-rural zone
Open space
Employment
Major Estates

Scale: 1: 10,000

Weston



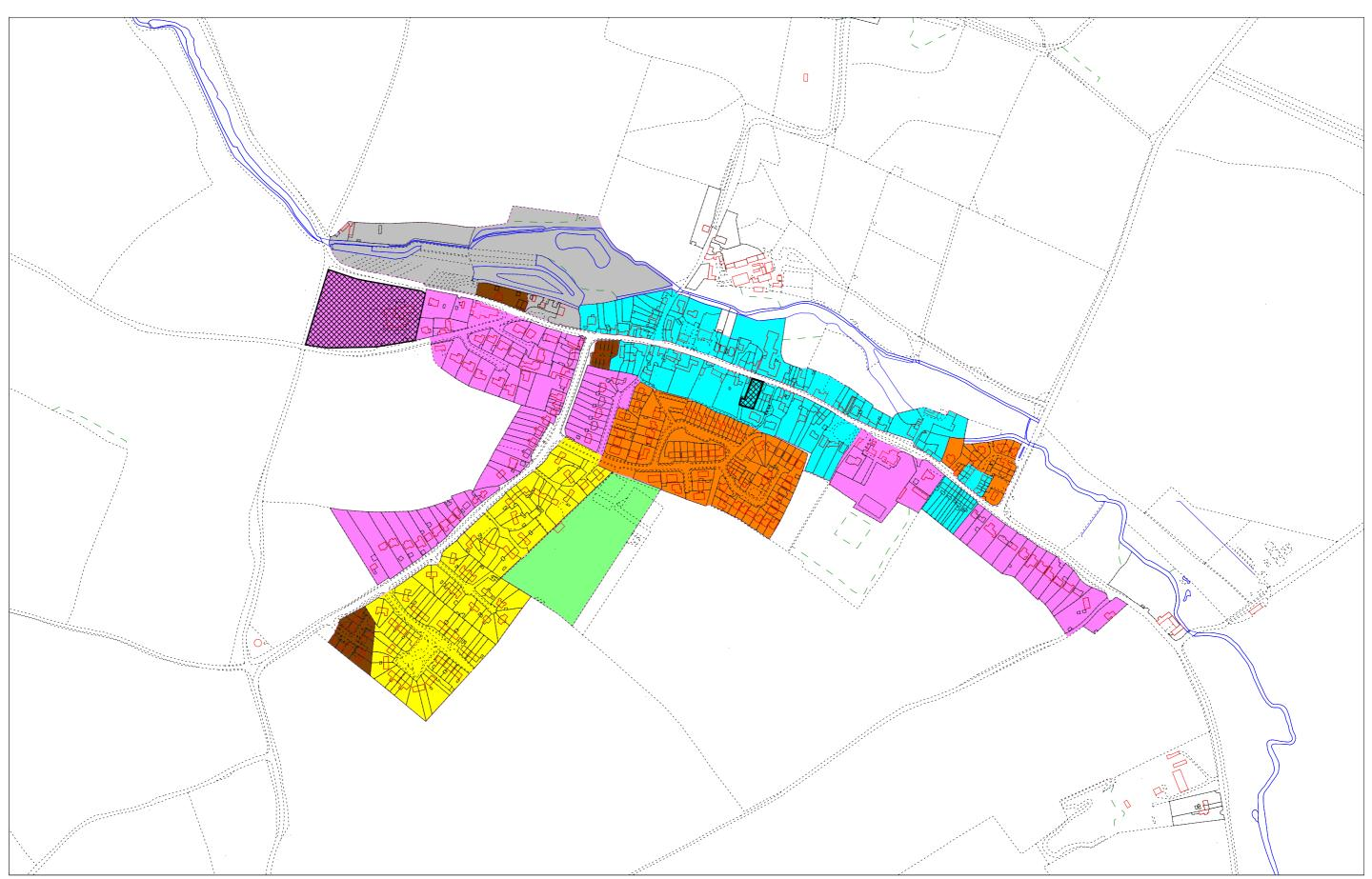
This map is reproduced from Ordnance Survey material with permission of OS on behalf of the Controller of Her Majesty's Stationary Office. Unauthorised reproduction infringes Crown copyrig ht and may lead to prosecution or civil proceedings. North Hertfordshire District Council OS Licence No. 100018622 2010

Pre 1st World War Garden City Suburban Lower density mixed residential Semi-rural zone

Higher density post-war
Modern infill
Semi-rural zone
Open space
Employment
Major Estates

Scale: 1: 10,000

Whitwell



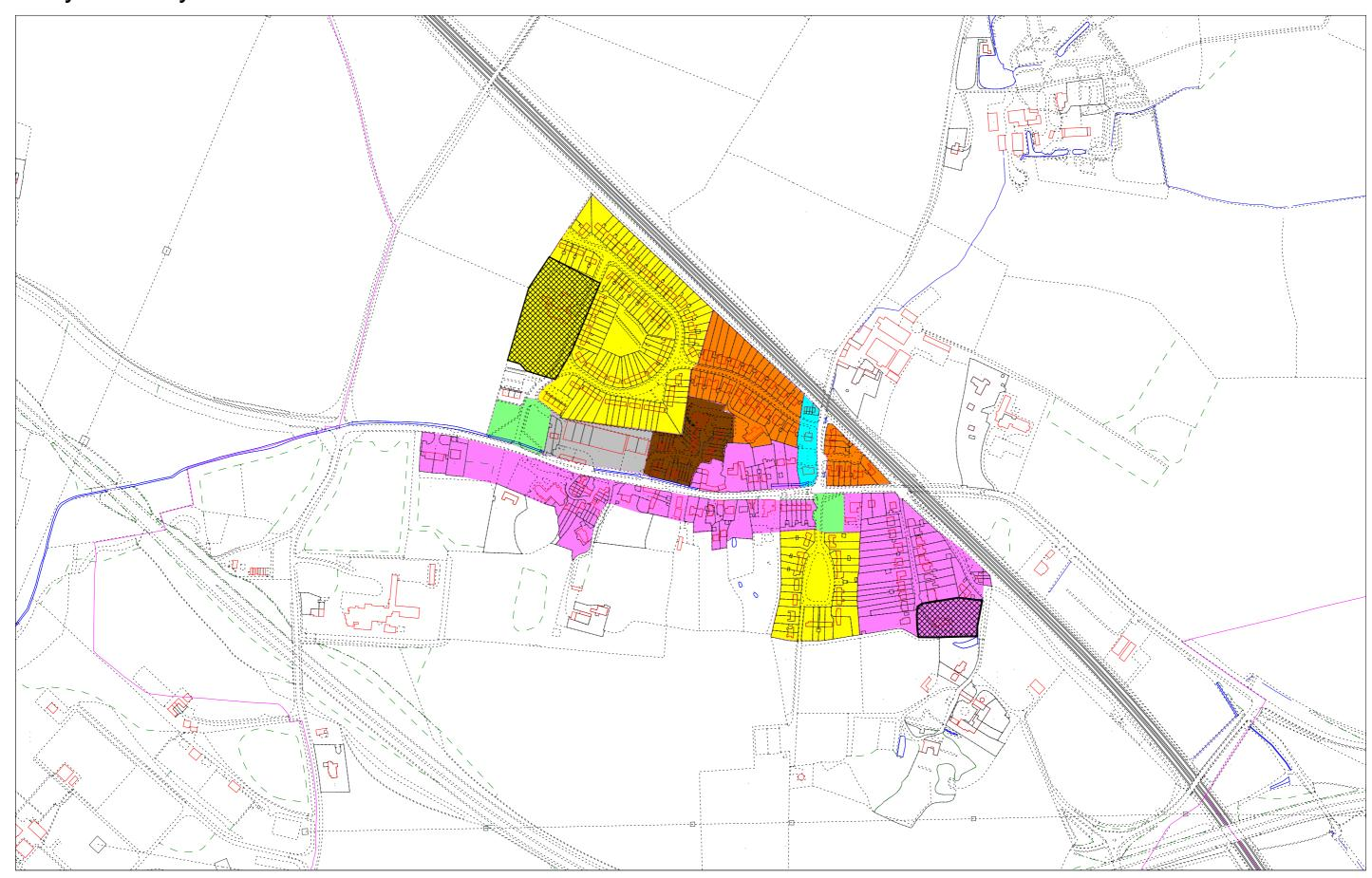
This map is reproduced from Ordnance Survey material with permission of OS on behalf of the Controller of Her Majesty's Stationary Office. Unauthorised reproduction infringes Crown copyrig ht and may lead to prosecution or civil proceedings. North Hertfordshire District Council OS Licence No. 100018622 2010

Pre 1st World War Garden City Suburban Lower density mixed residential Semi-rural zone

Higher density post-war
Modern infill
Semi-rural zone
Open space
Employment
Major Estates

Scale: 1: 5,000

Little Wymondley



This map is reproduced from Ordnance Survey material with permission of OS on behalf of the Controller of Her Majesty's Stationary Office. Unauthorised reproduction infringes Crown copyrig ht and may lead to prosecution or civil proceedings. North Hertfordshire District Council OS Licence No. 100018622 2010

Pre 1st World War Garden City Suburban Lower density mixed residential Semi-rural zone

Higher density post-war
Modern infill
Semi-rural zone
Open space
Employment
Major Estates

Scale: 1: 5,000